Recreational Data from 2005 from the MWRD Boat Crew

١

¥

PATROL: CSDO & NP/17

DATE: 3-2-05

FLOATABLES

If cleanup by Debris Control is advisable contact: Channel Maintenance Office: (708) 588-4040 Greg LaFlame - (708) 220-7143 Tony Pihl - (708) 380-9804

| CSO | Lawrence Ave. Active | Racine Ave. | Active |
|-----|----------------------|-------------|--------|
| | Inactive | Inactive | |

| TIME | LOCATION | DESCRIPTION (Type of Debris) Sanitary, Wind Blown, Dumped | EST. AMOUNT OF DEBRIS | Photo # | Contact |
|------|----------|--|--------------------------|------------|---------|
| | | | | | |
| | | • | | | |
| | | | | | |
| | | | | | |

Bridge and Bank Activity

| Location | Activity Observed | | | | |
|----------|--------------------------------|--|--|--|--|
| | 1 each | | | | |
| | | | | | |
| Location | Illegal Fleeting, Barge ID #'s | | | | |
| | | | | | |
| | | | | | |

Signature:

| Activity | North Shore Channel | North Branch | Main and S. Branch | CSSC above Junction | CSSC below Junction | Cal-Sag | Little Calumet River |
|---------------------------------|---------------------------|-----------------|--------------------------|------------------------|------------------------|---------|----------------------------|
| Swimming, diving or jumping | | | ' | | | | |
| Skiing or Tubing Wading | | | | | | | |
| Canoeing, sculling, or kayaking | | | | | | | |
| Fishing | | | [] | | | μ | |
| Other: | 9 | | | | | | <u> </u> |
| 1 he | <u>L</u> ; | | | | | | |
| Observer(s): | | | | | Date: | | |
| | | | | | | | |

PATROL: South

DATE: 3-11-55

FLOATABLES

If cleanup by Debris Control is advisable contact: Channel Maintenance Office: (708) 588-4040 Greg LaFlame - (708) 220-7143 Brian Kalada - (708) 380-9804

| CSO | Lawrence Ave. Active | Racine Ave. Active |
|-----|----------------------|--------------------|
| | Inactive | Inactive |

| TIME | LOCATION | DESCRIPTION (Type of Debris) Sanitary, Wind Blown, Dumped | EST. AMOUNT OF DEBRIS | Photo # | Contact |
|------|----------|--|--------------------------|------------|---------|
| | | | | | |
| | | | | | |
| | | N/A | • | | |
| | | | | | |

Bridge and Bank Activity

| Location | Activity Observed |
|----------|--------------------------------|
| | N/A |
| Location | Illegal Fleeting, Barge ID #'s |
| | |

Signature: Mean

| Activity | North Shore Channel | North Branch | Main and S. Branch | CSSC above Junction | CSSC below Junction | Cal-Sag | Little Calumet River |
|---|---------------------------|-----------------|--------------------------|------------------------|------------------------|---------|----------------------------|
| Swimming, diving or jumping Skiing or Tubing | | | | · _ | | | |
| Wading Canoeing, sculling, or kayaking | | | | | | | |
| Fishing Other: | | | | | | | |
| Comments: | , - | | | | | | |
| Observer(s): | | | | | Date: 3-11-0 | 5 | |

PATROL: MS Bribg for

DATE: 3 21.05

FLOATABLES

If cleanup by Debris Control is advisable contact: Channel Maintenance Office: (708) 588-4040 Greg LaFlame - (708) 220-7143 Brian Kalada - (708) 380-9804

| CSO | Lawrence Ave. Active | Racine Ave. Active |
|-----|----------------------|--------------------|
| | Inactive | Inactive |

| TIME | LOCATION | DESCRIPTION (Type of Debris) Sanitary, Wind Blown, Dumped | EST. AMOUNT OF DEBRIS | Photo # | Contact |
|------|----------|--|--------------------------|------------|---------|
| | | NUME | | | |
| | | | | | |
| | | | | | |
| | | | | | |

Bridge and Bank Activity

| Activity Observed |
|--------------------------------|
| |
| |
| |
| Illegal Fleeting, Barge ID #'s |
| · · · |
| |
| |

Signature:_

| Activity | North Shore Channel | North Branch | Main and S. Branch | CSSC above Junction | CSSC below Junction | Cal-Sag | Little Calumet River |
|---|---------------------------|-----------------|--------------------------|------------------------|------------------------|---------|----------------------------|
| Swimming, diving or jumping Skiing or Tubing Wading Canoeing, sculling, or kayaking Fishing | | | | <i>"</i> | | | |
| Other: Comments: Observer(s) | <u>/</u> | <u></u> | | | Date: | | |

PATROL: NPO & NPD 45

DATE: 3.22.05

FLOATABLES

If cleanup by Debris Control is advisable contact: Channel Maintenance Office: (708) 588-4040 Greg LaFlame - (708) 220-7143 Tony Pihl - (708) 380-9804

| CSO | Lawrence Ave. Active | Racine Ave. | Active |
|-----|----------------------|-------------|--------|
| | Inactive | Inactive | |

| TIME | LOCATION | DESCRIPTION (Type of Debris) Sanitary, Wind Blown, Dumped | EST. AMOUNT OF DEBRIS | Photo # | Contact |
|------|----------|--|--------------------------|------------|---------|
| | | Southfolk of So. Branch | NORR | | |
| 1100 | KINSZIE | CUPS Bottles Blowpin | ned | | |
| 1130 | contland | Same | | | |
| 13 | | | | | |

Bridge and Bank Activity

| Location | Activity Observed |
|------------------|---|
| Sol, Doosevel TT | 4 cample NobHoward & Raw 1 comper |
| Sel Hayison | 1 cappie |
| | Life Enck in water of FullerTon & Diversion |
| Location | ✓ Illegal Fleeting, Barge ID #'s |
| South of Noward | East Bank wood dobies dunged into channe |
| | |

| | North Shore | North | Main and S. | CSSC above | CSSC below | | Little Calumet |
|---------------------------------|----------------|--------|----------------|------------|------------|---------|-------------------|
| Activity | Channel | Branch | Branch | Junction | Junction | Cal-Sag | River |
| Swimming, diving or jumping | | | | • | | | |
| Skiing or Tubing | | | | | | | |
| Wading | | | | | | | |
| Canoeing, sculling, or kayaking | | | 111 | | | | |
| Fishing | /11 | | | | | | |
| · Other: | 2 | | | | | | |
| Comments: | / | | • | | | | |
| Observer(s): | | | | | Date: | | |
| | | | | - | | | |

PATROL: CAL. D.D. + NPDES

DATE: 3-23-05

FLOATABLES

If cleanup by Debris Control is advisable contact: Channel Maintenance Office: (708) 588-4040 Greg LaFlame - (708) 220-7143 Brian Kalada - (708) 380-9804

| CSO | Lawrence Ave. Active | Racine Ave. Active |
|-----|----------------------|--------------------|
| | Inactive | Inactive |

| TIME | LOCATION | DESCRIPTION (Type of Debris) Sanitary, Wind Blown, Dumped | EST. AMOUNT OF DEBRIS | Photo # | Contact |
|------|----------|--|--------------------------|------------|---------|
| | | NONE | | | |
| | | | | | |
| | | | | | |
| | | · . | | | |

Bridge and Bank Activity

| Location | Activity Observed |
|----------|--------------------------------|
| | NO EAGLES |
| Location | Illegal Fleeting, Barge ID #'s |
| | • |

Signature:_

| • Activity | North Shore Channel | North Branch | Main and S. Branch | CSSC above Junction | CSSC below Junction | Cal-Sag | Little Calumet River |
|--|---------------------------------------|-----------------|--------------------------|------------------------|------------------------|---------|----------------------------|
| Swimming, diving or jumping Skiing or Tubing. Wading Canoeing, sculling, or kayaking Fishing | · · · · · · · · · · · · · · · · · · · | | | | | | |
| Other: Comments: Observer(s): | 4 | | | | Date: | | |

PATROL: CSDU & MMPS

DATE: 3-23.05

FLOATABLES

If cleanup by Debris Control is advisable contact: Channel Maintenance Office: (708) 588-4040 Greg LaFlame - (708) 220-7143 Brian Kalada - (708) 380-9804

| CSO | Lawrence Ave. Active | Racine Ave. Active |
|-----|----------------------|--------------------|
| | Inactive | Inactive |

| TIME | LOCATION | DESCRIPTION (Type of Debris) Sanitary, Wind Blown, Dumped | EST. AMOUNT OF DEBRIS | Photo # | Contact |
|------|----------|--|--------------------------|------------|---------|
| | | NUNY | | • | : |
| | | / | | | |
| | | | | | |
| | | | | | |

Bridge and Bank Activity

| Location | Activity Observed |
|----------|--------------------------------|
| Hawk | Sitting on Earlos NEST |
| | 7 |
| | |
| Location | Illegal Fleeting, Barge ID #'s |
| | |
| | |
| | |

Signature:_

| Activity | North Shore Channel | North Branch | Main and S. Branch | CSSC above Junction | CSSC below Junction | Cal-Sag | Little Calumet River |
|--------------------------------------|---------------------------|-----------------|--------------------------|------------------------|------------------------|---------|----------------------------|
| Swimming, diving or jumping | | | | | | | |
| Skiing or Tubing | | | | | | | |
| Wading | • | | | | | | |
| Canoeing, sculling, or kayaking | | | | | | | |
| Fishing | 2 | | | | | | |
| Other: | ! <u></u> | | | | | | |
| Comments: | Z | | | | | | |
| Observer(s): | | | | | Date: | | |
| | | | | 1 | | | |

PATROL: SNPDPS

DATE: 3 2405

FLOATABLES

If cleanup by Debris Control is advisable contact: Channel Maintenance Office: (708) 588-4040 Greg LaFlame - (708) 220-7143 Brian Kalada - (708) 380-9804

| CSO | Lawrence Ave | Active | Racine Ave. | Active_ | |
|-------|--------------|----------|-------------|---------|--|
| | Inactive | - | Inactive | | |
| S/B @ | Dan Ryan | Active | Debris: | | |
| South | Bank | Inactive | | | |

| TIME | LOCATION | DESCRIPTION (Type of Debris) Sanitary, Wind Blown, Dumped | EST. AMOUNT OF DEBRIS | Photo # | Contact |
|------|----------|--|--------------------------|------------|---------|
| | | NUA C | | | |
| | • | | | | |
| | | | | | |
| | • | | | | |

Bridge and Bank Activity

| Location | Activity Observed |
|----------|--------------------------------|
| | |
| | |
| Location | Illegal Fleeting, Barge ID #'s |

Signature:__

| Activity | North Shore Channel | North Branch | Main and S. Branch | CSSC above Junction | CSSC below Junction | Cal-Sag | Little Calumet River |
|---------------------------------|---------------------------|-----------------|--------------------------|------------------------|------------------------|---------|----------------------------|
| Swimming, diving or jumping | | | | <u> </u> | | | |
| Skiing or Tubing Wading | | | | · | | | |
| Canoeing, sculling, or kayaking | | | | | | | |
| Fishing | | | | | | | |
| Other: | | | | | l | | |
| Comments: | | | | | | | |
| Observer(s): | | | | | Date: | | |
| | | | | | • | | |

PATROL: NPOKAPDP

DATE: 3.29.05

FLOATABLES

If cleanup by Debris Control is advisable contact: Channel Maintenance Office: (708) 588-4040 Greg LaFlame - (708) 220-7143 Brian Kalada - (708) 380-9804

| CSO | Lawrence Ave | . Active | Racine Ave. | Active | | | |
|-------|--|------------------|---------------|-------------|-------|------------|--|
| | Inactive X | | Inactive_ X | _ · | • | | |
| S/B @ | Dan Ryan | Active | Debris: | | | - A | |
| South | Bank | Inactive χ | 1 | | | | |
| | Bubbly creek had I Big ROFT of SamiTany Products | | | | | | |
| TIME | LOCATION | DESCRIPTION (1 | | EST. AMOUNT | Photo | Contact | |
| | | Sanitary, Wind H | Blown, Dumped | OF DEBRIS | # | | |
| 1000 | Kuzry | Paper cups bot | has Blouinin | Wed | | | |
| 1520 | Candilato | 5 Sam | | - 1] | | | |
| | Madisur | | \ \ | | | | |
| 1620 | 298 | Paper & W: | od debin | Ned | | | |
| | | Ũ | | | | | |

Bridge and Bank Activity

| Location | Activity Observed |
|---------------|---------------------------------|
| Foster W. | 1 cann |
| Devon 4, | 2 Lampers |
| Location | Tillegal Fleeting, Barge ID #'s |
| - AURINCE PUM | e Station Full of Sniffiti |

Signature:_

| Activity | North Shore Channel | North Branch | Main and S. Branch | CSSC above | CSSC below Junction | Cal-Sag | Little Calumet River |
|---|---------------------------|-----------------|--------------------------|------------|------------------------|---------|----------------------------|
| Swimming, diving or jumping Skiing or Tubing | | | | | · · · · | • | |
| Wading | | | | | | | |
| Canoeing, sculling, or kayaking Fishing | 17 | 711 | THESHA | · | | · · · · | |
| Other: | | | | | | | |
| Comments: | | | | | - | | |
| | | • | • | | | | |
| Observer(s) | | | | - | Date: | | |

PATROL: <SPO & APAPS

DATE: 3.30.95

FLOATABLES

If cleanup by Debris Control is advisable contact: Channel Maintenance Office: (708) 588-4040 Greg LaFlame - (708) 220-7143 Brian Kalada - (708) 380-9804

| CSO | Lawrence Ave. Active | Racine Ave. Active |
|-----|----------------------|--------------------|
| | Inactive | Inactive |

| TIME | LOCATION | DESCRIPTION (Type of Debris) Sanitary, Wind Blown, Dumped | EST. AMOUNT OF DEBRIS | Photo # | Contact |
|------|----------|--|--------------------------|------------|---------|
| | | NONe | | | |
| | | | | | |
| | | | | | |
| | • | | | | |

Bridge and Bank Activity

| Activity Observed | | | |
|--------------------------------|--|--|--|
| | | | |
| · · · | | | |
| · · | | | |
| Illegal Fleeting, Barge ID #'s | | | |
| | | | |
| | | | |
| | | | |

| Sig | nature: | ; |
|-----|---------|---|
|-----|---------|---|

| Activity | North Shore Channel | North Branch | Main and S. Branch | CSSC above Junction | CSSC below Junction | Cal-Sag | Little Calumet River |
|---------------------------------|---------------------------------------|-----------------|--------------------------|------------------------|------------------------|---------|----------------------------|
| Swimming, diving or jumping | | | | | | | |
| Skiing or Tubing Wading | · · · · · · · · · · · · · · · · · · · | | | | | ···· | |
| Canoeing, sculling, or kayaking | | | | | | | |
| Other: | 0 | | | | | 114 | +## |
| Comments: | | | | | | | |
| Observer(s): | | | | | Date: | | |
| | | | | | | | · |

PDAS PATROL:

DATE: 3.3/05

FLOATABLES

If cleanup by Debris Control is advisable contact: Channel Maintenance Office: (708) 588-4040 Greg LaFlame - (708) 220-7143 Brian Kalada - (708) 380-9804

| CSO Lawr | ence Ave. Act: | i | Racine Ave. | Active |
|----------|----------------|---|-------------|--------|
| Inac | tive | | Inactive | |

| TIME | LOCATION | DESCRIPTION (Type of Debris) Sanitary, Wind Blown, Dumped | EST. AMOUNT OF DEBRIS | Photo # | Contact |
|------|----------|--|--------------------------|------------|---------|
| (6Yu | Inclion | wood debrig | med | | |
| | | | | | |
| | | | | | |

Bridge and Bank Activity

| Location | Activity Observed |
|--------------------|--------------------------------|
| Material yard ATSI | Ephynst. gal crah 1015 |
| | |
| | |
| Location | Illegal Fleeting, Barge ID #'s |
| | |
| | |
| | |

Signature:_

| Activity | North Shore Channel | North Branch | Main and S. Branch | CSSC above Junction | CSSC below Junction | Cal-Sag | Little Calumet River |
|---|---------------------------|-----------------|--------------------------|------------------------|------------------------|---------|----------------------------|
| Swimming, diving or jumping | | | | | | | |
| Skiing or Tubing | | | | | · · · · · · | | |
| Wading Canoeing, sculling, or kayaking | | | | | | | |
| Fishing | | | | | - | | |
| Other: | | | | | | | |
| Comments: | _ | | | | | | |
| | Λ | | | | | | |
| Observer(s): | | | | | Date: | | |
| | | | | | · | | |

PATROL: N.D.O. + NPDES TRIP LOG

DATE: 5-3-05

FLOATABLES

If cleanup by Debris Control is advisable contact: Channel Maintenance Office: (708) 588-4040 Greg LaFlame - (708) 220-7143 Brian Kalada - (708) 380-9804

| CSO | Lawrence Ave | Active | Racine Ave, | Active | |
|-------|--------------|------------|-------------|--------|--|
| | Inactive X | - | Inactive X | | |
| S/B @ | Dan Ryan | Active | Debris: | | |
| South | Bank | Inactive_X | | | |

| TIME | LOCATION | DESCRIPTION (Type of Debris) Sanitary, Wind Blown, Dumped | EST. AMOUNT OF DEBRIS | Photo # | Contact |
|------|----------|--|--------------------------|------------|---------|
| | | . NOPE | | | |
| | | | | | |
| | | | | | |
| | | | | | |

Bridge and Bank Activity

| Location | Activity Observed |
|----------|--------------------------------|
| | |
| | |
| Location | Illegal Fleeting, Barge ID #'s |
| Location | Illegal Fleeting, Barge ID #'s |

| S | ig | na | tı | ur | e | : |
|---|----|----|----|----|---|---|
|---|----|----|----|----|---|---|

| Activity | North Shore Channel | North Branch | Main and S. Branch | CSSC above Junction | CSSC below Junction | Cal-Sag | Little Calumet River |
|---------------------------------|---------------------------|-----------------|--------------------------|------------------------|------------------------|---------|----------------------------|
| Swimming, diving or jumping | | | | | · · · | · | |
| Skiing or Tubing Wading | | | | | · · · | | |
| Canoeing, sculling, or kayaking | | | 1111 | | ····· | | · |
| Other: | | | | | | | |
| Comments: | | | | | | | |
| | | | • | | | • • | |
| Observer(s): | 011 | | | | Date: | | |
| Capi | -0 0 | | | | | | |

PATROL: Collar

DATE: 5-4-05

۰.

FLOATABLES

If cleanup by Debris Control is advisable contact: Channel Maintenance Office: (708) 588-4040 Greg LaFlame - (708) 220-7143 Brian Kalada - (708) 380-9804

| CSO | Lawrence Ave | Active | Racine Ave. | Active |
|-------|--------------|----------|-------------|--------|
| | Inactive | | Inactive | · · |
| S/B @ | Dan Ryan | Active | Debris: | |
| South | Bank | Inactive | | |

| TIME | LOCATION | DESCRIPTION (Type of Debris) Sanitary, Wind Blown, Dumped | EST. AMOUNT OF DEBRIS | Photo # | Contact |
|------|----------|--|--------------------------|------------|---------|
| | · | 1 | | | |
| | | N/A | | | |
| | | h. | | | |
| | | | | | · · |

Bridge and Bank Activity

| | NIA |
|----------|--------------------------------|
| | |
| Location | Illegal Fleeting, Barge ID #'s |

| Recreational Survey of (| Chicago Ar | rea Water | Signat way Syst | | r approxima | te number | seen.) |
|---|---------------------------|-----------------|--------------------------|------------------------|------------------------|---------------------------------------|----------------------------|
| Activity | North Shore Channel | North Branch | Main and S. Branch | CSSC above Junction | CSSC below Junction | Cal-Sag | Little Calumet River |
| Swimming, diving or jumping Skiing or Tubing Wading | | | | | | • | |
| Canoeing, sculling, or kayaking Fishing Other: | | | | -2 | | · · · · · · · · · · · · · · · · · · · | |
| Comments: | | | | | | | |
| Observer(s): | | | • | | Date: 5-4- | 05 | |

PATROL: SOUTH NPLES

DATE: 5-5-05

FLOATABLES

If cleanup by Debris Control is advisable contact: Channel Maintenance Office: (708) 588-4040 Greg LaFlame - (708) 220-7143 Brian Kalada - (708) 380-9804

| CSO | Lawrence Ave Inactive | Active | Racine Ave. Inactive | Active |
|-------|--------------------------|----------|-------------------------|---------|
| S/B @ | Dan Ryan | Active | Debris: | · · · · |
| South | Bank | Inactive | | |

| TIME | LOCATION | DESCRIPTION (Type of Debris) Sanitary, Wind Blown, Dumped | EST. AMOUNT OF DEBRIS | Photo # | Contact |
|------|----------|--|--------------------------|------------|---------|
| | | NONE | | | |
| | | · · · · · · · · · · · · · · · · · · · | | | |
| | | | | | |
| | | | | | |

Bridge and Bank Activity

| Location | Activity Observed |
|----------|--------------------------------|
| | · · |
| | |
| | |
| Location | Illegal Fleeting, Barge ID #'s |

Signature:_

| Activity | North Shore Channel | North Branch | Main and S. Branch | CSSC above Junction | CSSC below Junction | Cal-Sag | Little Calumet River |
|---------------------------------|--|-----------------|--------------------------|------------------------|------------------------|----------|----------------------------|
| Swimming, diving or jumping | | | | | <u> </u> | · . | |
| Skiing or Tubing Wading | ,,,,,,,,,,,,,,,,,,,,,,,,,,,,,,,,,,,,,, | | | | | | |
| Canoeing, sculling, or kayaking | | | | | | | |
| Other: <i>Fishing</i> | | | | | 111 | <u> </u> | |
| Comments: | | | | | | | |
| | | • | | | | · , | |
| Observer(s): L WARD | 9 | | | | Date: | | |

NDO & NPDES PATROL:

DATE: 51/05

FLOATABLES

If cleanup by Debris Control is advisable contact: Channel Maintenance Office: (708) 588-4040 Greg LaFlame - (708) 220-7143 Brian Kalada - (708) 380-9804

| Inactive | ve Racine Ave. Active_ Inactive | |
|--|------------------------------------|--|
| S/B @ Dan Ryan Activ South Bank Inact | | |

| TIME | LOCATION | DESCRIPTION (Type of Debris) Sanitary, Wind Blown, Dumped | EST. AMOUNT OF DEBRIS | Photo # | Contact |
|------|----------|--|--------------------------|------------|---------------------------------------|
| | KINZIE | MIX+d Jebass Blowark | nor | | · · · · · · · · · · · · · · · · · · · |
| | | | | | |
| | | · · · · | · · · | | • |
| | | | | | |

Bridge and Bank Activity

| Location | Activity Observed |
|-------------|--------------------------------|
| 179 Um W.Si | le 3 camples |
| Location | Illegal Fleeting, Barge ID #'s |
| | · · · · · |

Signature:_

| Activity | North Shore Channel | North Branch | Main and S. Branch | CSSC above Junction | CSSC below Junction | Cal-Sag | Little Calumet River |
|--|---------------------------|-----------------|--------------------------|------------------------|------------------------|---------------------------------------|---------------------------------------|
| Swimming, diving or jumping Skiing or Tubing Wading Canoeing, sculling, or kayaking | | | | | · · · · | | · · · · · · · · · · · · · · · · · · · |
| Other: Comments: | | · . | | | | · · · · · · · · · · · · · · · · · · · | |
| Observer(s): | | | | | Date: | • • • • • • • • • • | · |

PATROL: CSDU

DATE: 512.05

FLOATABLES

If cleanup by Debris Control is advisable contact: Channel Maintenance Office: (708) 588-4040 Greg LaFlame - (708) 220-7143 Brian Kalada - (708) 380-9804

| CSO La | wrence Ave | . Active | Racine Ave. | Active | |
|----------|------------|----------|-------------|--------|---|
| In | nactive | • • • | Inactive | | • |
| S/B @ Da | an Ryan | Active | Debris: | | |
| South Ba | ank | Inactive | | | |

| TIME | LOCATION | DESCRIPTION (Type of Debris) Sanitary, Wind Blown, Dumped | EST. AMOUNT OF DEBRIS | Photo # | Contact |
|------|----------|--|--------------------------|------------|---------|
| | | DINY | | | |
| | | | | | |
| | | | | | |

Bridge and Bank Activity

| Location | Activity Observed |
|----------|--------------------------------|
| S-PR 5 | OSPARU NEST |
| | |
| Location | Illegal Fleeting, Barge ID #'s |
| | |

Signature:_

| Activity | North Shore Channel | North Branch | Main and S. Branch | CSSC above | CSSC below Junction | Cal-Sag | Little Calumet River |
|---|---------------------------|-----------------|--------------------------|------------|------------------------|---------------------------------------|----------------------------|
| Swimming, diving or jumping Skiing or Tubing | | | | | | | |
| Wading | | | | | | | |
| Canoeing, sculling, or kayaking | | | | | | | |
| Fishing | | | | | | | //// |
| Other: Comments: | | | | | | · · · · · · · · · · · · · · · · · · · | |
| Comments. | | | | | | | |
| | | | • | • | | ••• | |
| Observer(s): | | | | | Date: | | |
| Khirle | | <u>_</u> ,, | | | | | |

PATROL: SO. NPDES

DATE: 5.13.05

FLOATABLES

If cleanup by Debris Control is advisable contact: Channel Maintenance Office: (708) 588-4040 Greg LaFlame - (708) 220-7143 Brian Kalada - (708) 380-9804

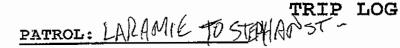
| CSO | Lawrence Ave | Active | Racine Ave. | Active | |
|-------|--------------|---|-------------|--------|---|
| | Inactive | - · _ · _ = ~ - ~ - ~ - ~ - ~ - ~ - ~ - ~ - ~ - ~ | Inactive | | • |
| S/B @ | Dan Ryan | Active | Debris: | | |
| South | Bank | Inactive | | | |

| TIME | LOCATION | DESCRIPTION (Type of Debris) Sanitary, Wind Blown, Dumped | EST. AMOUNT OF DEBRIS | Photo # | Contact |
|------|----------|--|--------------------------|------------|---------|
| | | | | | |
| | | | | | |
| | · · · | · · · · · · · · · · · · · · · · · · · | | | |
| | | | | | • |

Bridge and Bank Activity

| Location | Activity Observed |
|----------------------|--------------------------------|
| 5 Mile down STREAM / | 04, ve / Egg/e |
| | |
| Location | Illegal Fleeting, Barge ID #'s |
| | |

| Recreational Survey of (| Chicago An | rea Water | Signat way Syst | - | approxima | te number | seen.) |
|--|---------------------------|-----------------|--------------------------|------------------------|---------------------------------------|------------|----------------------------|
| Activity | North Shore Channel | North Branch | Main and S. Branch | CSSC above Junction | CSSC below Junction | Cal-Sag | Little Calumet River |
| Swimming, diving or jumping Skiing or Tubing Wading Canoeing, sculling, or kayaking | | | | | · · · · · · · · · · · · · · · · · · · | | |
| Other: Comments: | | | | 11//-/ | | <u>11:</u> | |
| Observer(s): | 7 | | • | | Date: | • . | |
| . Chle | 7 | | | | | | |



DATE: 5-(6-05

.

FLOATABLES

If cleanup by Debris Control is advisable contact: Channel Maintenance Office: (708) 588-4040 Greg LaFlame - (708) 220-7143 Brian Kalada - (708) 380-9804

| CSO | Lawrence Ave | Active | Racine Ave. | Active |
|-------|--------------|----------|-------------|--------|
| | Inactive | - | Inactive | |
| S/B @ | Dan Ryan | Active | Debris: | |
| South | Bank | Inactive | | |

| TIME | LOCATION | DESCRIPTION (Type of Debris) Sanitary, Wind Blown, Dumped | EST. AMOUNT OF DEBRIS | Photo # | Contact |
|------|----------|--|--------------------------|------------|---------|
| | | NONE | | | |
| | | | | | |
| | | | | | |
| | | | | | |

Bridge and Bank Activity

| Location | Activity Observed |
|----------|--------------------------------|
| | |
| Location | Illegal Fleeting, Barge ID #'s |

Signature:_

| Activity | North Shore Channel | North Branch | Main and S. Branch | CSSC above Junction | CSSC below Junction | Cal-Sag | Little Calumet River |
|---|---------------------------|-----------------|--------------------------|------------------------|------------------------|---------|----------------------------|
| Swimming, diving or jumping Skiing or Tubing Wading | · | | | | | | |
| Canoeing, sculling, or kayaking Fishing | | | | | | | |
| Other: Comments: | | | | | | | • |
| Observer(s) ODDDU | | | | | Date: | | |
| <u>s</u> | | | | | | | |

NDOG NOIDOS PATROL:

DATE: 5-17.05

FLOATABLES

If cleanup by Debris Control is advisable contact: Channel Maintenance Office: (708) 588-4040 Greg LaFlame - (708) 220-7143 Brian Kalada - (708) 380-9804

| CSO | Lawrence Ave | Active | Racine Ave. | Active |
|-------|--------------|------------|-------------|--------|
| | Inactive_K | | Inactive X | • |
| S/B @ | Dan Ryan | Active | Debris: | |
| South | Bank | Inactive_X | | |

| TIME | LOCATION | DESCRIPTION (Type of Debris) Sanitary, Wind Blown, Dumped | EST. AMOUNT Phot OF DEBRIS # | o Contact C4+ζS |
|------|--------------|--|---------------------------------|--------------------|
| 0930 | Bubbly GAPE, | K SANTERN Provida | aluTOF SEVA | RoFIS |
| 1000 | Antrak | 1 Set al Staini | | ' <i>e</i> / |
| 1120 | KINZIY | Blown IN cups PE | | |
| | | | | |

Bridge and Bank Activity

| ouplie sloppy campsile |
|--------------------------------|
| |
| Illegal Fleeting, Barge ID #'s |
| |

Signature:_

. •

| Activity | North Shore Channel | North Branch | Main and S. Branch | · CSSC above Junction | CSSC below Junction | Cal-Sag | Little Calumet River | | |
|---|---------------------------|-----------------|--------------------------|-----------------------------|------------------------|---------------------------------------|----------------------------|--|--|
| Swimming, diving or jumping Skiing or Tubing | | ····· | | | · | • | · | | |
| Wading | | | | | | · · · · · · · · · · · · · · · · · · · | | | |
| Canoeing, sculling, or kayaking Fishing | <i></i> | 7 | 7/ | 1011- | | | | | |
| Other: | | | | | | | | | |
| Comments: | Comments: | | | | | | | | |
| Observer(s): | l, | | | | Date: | | | | |

Recreational Survey of Chicago Area Waterway System. (Enter approximate number seen.)

PATROL: CAL + SOUTH DO, TRIP LOG



FLOATABLES

If cleanup by Debris Control is advisable contact: Channel Maintenance Office: (708) 588-4040 Greg LaFlame - (708) 220-7143 Brian Kalada - (708) 380-9804

| CSO | Lawrence Ave | Active | Racine Ave. Active | |
|-------|--------------|----------|--------------------|--|
| | Inactive | | Inactive | |
| S/B@ | Dan Ryan | Active | Debris: | |
| South | Bank | Inactive | | |

| TIME | LOCATION | DESCRIPTION (Type of Debris) Sanitary, Wind Blown, Dumped | EST. AMOUNT OF DEBRIS | Photo # | Contact |
|------|----------|--|--------------------------|------------|---------|
| | | NONE | | | |
| | | (| | | |
| | | · | | | |
| | | | | | |

Bridge and Bank Activity

| Location | Activity Observed | | | | |
|----------|--------------------------------|--|--|--|--|
| | | | | | |
| | · | | | | |
| Location | Illegal Fleeting, Barge ID #'s | | | | |
| | | | | | |

Signature:

| Activity | North Shore Channel | North Branch | Main and S. Branch | CSSC above Junction | CSSC below Junction | Cal-Sag | Little Calumet River |
|---|---------------------------|-----------------|--------------------------|------------------------|------------------------|------------------|----------------------------|
| Swimming, diving or jumping Skiing or Tubing | | | | | | | |
| Wading | | | | | | | |
| Canoeing, sculling, or kayaking Other: <i>PEC BOAT</i> | | | | 1 | | 714 i | |
| Comments: | | | | | . <u> </u> | . <u></u> | |
| | | | | | Deter | | |
| Observer(s): CONKOY | | | | | Date: | | |

PATROL: , UDETH

DATE: 5-19-05

FLOATABLES

If cleanup by Debris Control is advisable contact: Channel Maintenance Office: (708) 588-4040 Greg LaFlame - (708) 220-7143 Brian Kalada - (708) 380-9804

| CSO | Lawrence Ave | | Racine Ave. Active |
|-------|--------------|------------|--------------------|
| | Inactive 🖌 | - | Inactive |
| S/B @ | Dan Ryan | Active | Debris: |
| South | Bank | Inactive_/ | |

| TIME | LOCATION | DESCRIPTION (Type of Debris) Sanitary, Wind Blown, Dumped | EST. AMOUNT OF DEBRIS | Photo # | Contact |
|------|------------|--|--------------------------|------------|---------|
| | | . / | | | |
| | , <u> </u> | NA | | | |
| | | | | | |
| | | | | | • |

Bridge and Bank Activity

| Location | Activity Observed |
|----------|---------------------------------|
| | NA |
| Location | /Illegal Fleeting, Barge ID #'s |
| Location | NA |

Signature:_

| Recreational S | urvey | of | Chicago | Area | Waterway | System. | (Enter | approximate | number | seen. |) |
|----------------|-------|----|---------|------|----------|---------|--------|-------------|--------|-------|---|
|----------------|-------|----|---------|------|----------|---------|--------|-------------|--------|-------|---|

| Activity | North Shore Channel | North Branch | Main and S. Branch | CSSC above Junction | CSSC below Junction | Cal-Sag | Little Calumet . River |
|---------------------------------|---------------------------|-----------------|--------------------------|------------------------|---------------------|---------|------------------------------|
| Swimming, diving or jumping | | | | | | | |
| Skiing or Tubing Wading | | | | · · · | | | |
| Canoeing, sculling, or kayaking | 5 | | | | | | |
| Fishing | | | | - | | : | |
| Other: | | | | | | | |
| Comments: | • | | | | | | |
| | | | • | | _ | | |
| Observer(s): | | | | | Date: 5 - 19-0 | / | |
| Barock | | - | | | 5-19-0 | 13 | |

| PATROL: | PT | l |
|---------|----|---|
|---------|----|---|

DATE: 05/23/05

FLOATABLES

If cleanup by Debris Control is advisable contact: Channel Maintenance Office: (708) 588-4040 Greg LaFlame - (708) 220-7143 Brian Kalada - (708) 380-9804

| CSO Lawrence Ave Inactive | | Racine Ave. Inactive | Active | |
|------------------------------|----------------------|-------------------------|--------|--|
| S/B @ Dan Ryan South Bank | Active Inactive_X | Debris: | | |

| TIME | LOCATION | DESCRIPTION (Type of Debris) Sanitary, Wind Blown, Dumped | EST. AMOUNT OF DEBRIS | Photo # | Contact |
|------|-----------------|--|--------------------------|------------|---------|
| 0945 | HARRISON Bridge | WIRE SPOOL WOODON | | | |
| | | | | ···· | |
| | | | | | |

Bridge and Bank Activity

| Location | Activity Observed |
|----------|--------------------------------|
| | |
| | |
| · · · | |
| Location | Illegal Fleeting, Barge ID #'s |
| | |

Signature:_

| Activity | North Shore Channel | North Branch | Main and S. Branch | CSSC above Junction | CSSC below Junction | Cal-Sag | Little Calumet River |
|---|---------------------------|-----------------|--------------------------|------------------------|------------------------|---------|----------------------------|
| Swimming, diving or jumping Skiing or Tubing Wading | | | | | | · · | |
| Canoeing, sculling, or kayaking Fishing | | | | | | : | |
| Other: Comments: | | | | | | | |
| Observer(s): | | | | | Date: | · _ | |
| | | | | | | | |

PATROL: NORTH D.O.

DATE: 5-24-05

FLOATABLES

If cleanup by Debris Control is advisable contact: Channel Maintenance Office: (708) 588-4040 Greg LaFlame - (708) 220-7143 Brian Kalada - (708) 380-9804

| CSO | Lawrence Ave | Active | Racine Ave., | Active |
|-------|--------------|------------|--------------|--------|
| | Inactive_X | | Inactive X | |
| S/B @ | Dan Ryan | Active | Debris: | |
| South | Bank | Inactive X | | |

| TIME | LOCATION | DESCRIPTION (Type of Debris) Sanitary, Wind Blown, Dumped | EST. AMOUNT OF DEBRIS | Photo # | Contact |
|------|----------|--|--------------------------|------------|---------|
| | | NONE | | | |
| | | · · | | • • | |
| | <u>.</u> | | | | |
| | | | | | |

Bridge and Bank Activity

| Location | Activity Observed |
|----------|--------------------------------|
| · · · | |
| | |
| Location | Illegal Fleeting, Barge ID #'s |
| | • |

Signature:

| Activity | North Shore Channel | North Branch | Main and S. Branch | CSSC above Junction | CSSC below Junction | Cal-Sag | Little Calumet River |
|--|---------------------------|-----------------|--------------------------|------------------------|------------------------|---------------------------------------|----------------------------|
| Swimming, diving or jumping Skiing or Tubing Wading Canoeing, sculling, or kayaking | | | | | | · · · · · · · · · · · · · · · · · · · | |
| Other: | | 744 | | | | : | |
| Comments: | | | | | | <u> </u> | |
| Observer(\$): | | | | . | Date: | | |
| | | | | | | | |

PATROL: CSPO

DATE: 52505

FLOATABLES

If cleanup by Debris Control is advisable contact: Channel Maintenance Office: (708) 588-4040 Greg LaFlame - (708) 220-7143 Brian Kalada - (708) 380-9804

| CSO 1 | Lawrence Ave | . Active | Racine Ave. | Active |
|-------|--------------|----------|-------------|--------|
| | Inactive | | Inactive | - · |
| S/B@ | Dan Ryan | Active | Debris: | |
| South | Bank | Inactive | | |

| TIME | LOCATION | DESCRIPTION (Type of Debris) Sanitary, Wind Blown, Dumped | EST. AMOUNT OF DEBRIS | Photo # | Contact |
|------|----------|--|--------------------------|------------|---------|
| | | NORE | | | |
| | · | · | | | |
| | • | | | | |
| | | | | | |

Bridge and Bank Activity

| Location | Activity Observed |
|----------|--------------------------------|
| | · · · |
| Location | Illegal Fleeting, Barge ID #'s |

Signature:_

Recreational Survey of Chicago Area Waterway System. (Enter approximate number seen.)

| Activity | North Shore Channel | North Branch | Main and S. Branch | CSSC above Junction | CSSC below Junction | Cal-Sag | Little Calumet River |
|---|---------------------------|-----------------|--------------------------|------------------------|------------------------|---------|----------------------------|
| Swimming, diving or jumping Skiing or Tubing | | | | | | | |
| Wading | | | | | | | |
| Canoeing, sculling, or kayaking | | | | | | | |
| Fishing | | | | | | 14 | |
| Other: | | | | | | | ···· |
| Comments: | | | | | | | |
| Observer(s): | - | | | | Date: | | |

持

DATE: 5-26-05

FLOATABLES

TRIP LOG

If cleanup by Debris Control is advisable contact: Channel Maintenance Office: (708) 588-4040 Greg LaFlame - (708) 220-7143 Brian Kalada - (708) 380-9804

PATROL: SOUTH PPDES

| CSO | Lawrence Ave. Active Inactive | | Racine Ave. Inactive | Active_ | | |
|-------|----------------------------------|----------|-------------------------|---------|--|-------|
| S/B @ | Dan Ryan | Active | Debris: | | | - |
| South | Bank | Inactive | | | | |

| TIME | LOCATION | DESCRIPTION (Type of Debris) Sanitary, Wind Blown, Dumped | EST. AMOUNT OF DEBRIS | Photo # | Contact |
|------|----------|--|--------------------------|------------|---------|
| | | NONE | | | |
| | | 1 | | | |
| | | · · · · · · · · · · · · · · · · · · · | | | |
| | | | | | |

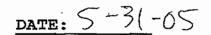
Bridge and Bank Activity

| Location | Activity Observed |
|----------|--------------------------------|
| • | |
| | · · · |
| Location | Illegal Fleeting, Barge ID #'s |
| | |

Signature:___

| Activity | North Shore Channel | North Branch | Main and S. Branch | CSSC above Junction | CSSC below Junction | Cal-Sag | Little Calumet River |
|---------------------------------|---------------------------|-----------------|--------------------------|------------------------|------------------------|---------|--|
| Swimming, diving or jumping | | | | | | | |
| Skiing or Tubing Wading | | | | | | | . |
| Canoeing, sculling, or kayaking | | | | | | | |
| Fishing | | | | 11 | | | |
| Other: | | | | · | | | |
| Comments: | | | | | | | |
| Observer(s): | 204 | | | | Date: | - | |

PATROL: CICERO TO HAFLEM TRIP LOG



FLOATABLES

If cleanup by Debris Control is advisable contact: Channel Maintenance Office: (708) 588-4040 Greg LaFlame - (708) 220-7143 Brian Kalada - (708) 380-9804

| CSO | Lawrence Ave | Active | Racine Ave. | Active | |
|-------|--------------|----------|-------------|--------|--|
| | Inactive | - | Inactive | | |
| S/B @ | Dan Ryan | Active | Debris: | | |
| South | Bank | Inactive | | | |

| TIME | LOCATION | DESCRIPTION (Type of Debris) Sanitary, Wind Blown, Dumped | EST. AMOUNT OF DEBRIS | Photo # | Contact |
|------|----------|--|--------------------------|------------|---------|
| | | NONE | | | |
| | | | | | |
| | | | | | |
| | | | | | |

Bridge and Bank Activity

| Location | Activity Observed |
|----------|--------------------------------|
| | |
| | |
| Location | Illegal Fleeting, Barge ID #'s |

Signature:_

| Activity | North Shore Channel | North Branch | Main and S. Branch | CSSC above Junction | CSSC below Junction | Cal-Sag | Little Calumet River |
|---------------------------------|---------------------------|-----------------|--------------------------|------------------------|------------------------|---------|----------------------------|
| Swimming, diving or jumping | | | | | | | |
| Skiing or Tubing Wading | | <u> </u> | | | | | |
| Canocing, sculling, or kayaking | | | | | | | |
| Fishing | | | | | | | |
| Other: | ·/ | <u> </u> | L | | | L | |
| Comments: | LCON | Roy | | | | | |
| Observer(s): | | (| | | Date: | | |
| | | | | • | | | |

PATROL: PC-1

DATE: 4/5/05

FLOATABLES

If cleanup by Debris Control is advisable contact: Channel Maintenance Office: (708) 588-4040 Greg LaFlame - (708) 220-7143 Brian Kalada - (708) 380-9804

| CSO I | Lawrence Ave | Active | Racine Ave. Active |
|---------|--------------|----------|--------------------|
|] | Inactive 🗹 | | Inactive |
| S/B@J | Dan Ryan | Active | Debris: |
| South 1 | Bank | Inactive | |

 TIME
 LOCATION
 DESCRIPTION (Type of Debris)
 EST. AMOUNT
 Photo
 Contact

 Sanitary, Wind Blown, Dumped
 OF DEBRIS
 #

Bridge and Bank Activity

| Location | Activity Observed | | | | | |
|----------|--------------------------------|--|--|--|--|--|
| | X / C X / I | | | | | |
| | MI A NE | | | | | |
| Location | Illegal Fleeting, Barge ID #'s | | | | | |
| | | | | | | |

| | | | Signat | | | | L |
|---|---------------------------|-----------------|--------------------------|------------------------|------------------------|-----------|----------------------------|
| Recreational Survey of (| Chicago An | rea Water | way Syst | em. (Enter | r approxima | te number | seen.) |
| Activity | North Shore Channel | North Branch | Main and S. Branch | CSSC above Junction | CSSC below Junction | · Cal-Sag | Little Calumet River |
| Swimming, diving or jumping Skiing or Tubing Wading | | | | | | · | |
| Canoeing, sculling, or kayaking Fishing | A | | 4 | | | : | |
| Other: | | | | | | | |
| Comments: | | | | | | · | |
| Observer(s): SPAGNOLO- | SALAZA | t h | | | Date: 4/5 | 105 | |

.

TRIP LOG

DATE: 4-6-05

PATROL: Cohened

FLOATABLES

If cleanup by Debris Control is advisable contact: Channel Maintenance Office: (708) 588-4040 Greg LaFlame - (708) 220-7143 Brian Kalada - (708) 380-9804

| CSO | Lawrence Ave | Active | Racine Ave. | Active |
|-------|--------------|----------|-------------|--------|
| | Inactive | - | Inactive | |
| S/B @ | Dan Ryan | Active | Debris: | |
| South | Bank | Inactive | | |

| TIME | LOCATION | DESCRIPTION (Type of Debris) Sanitary, Wind Blown, Dumped | EST. AMOUNT OF DEBRIS | Photo # | Contact |
|------|----------|--|--------------------------|------------|---------|
| | | . / | | | |
| | | NA | | - | |
| | | | | | |
| | | | | | |

Bridge and Bank Activity

| Location | Activity Observed |
|----------|--------------------------------|
| | |
| | N/A |
| Location | Illegal Fleeting, Barge ID #'s |
| | |

Signature:___

| Activity | North Shore Channel | North Branch | Main and S. Branch | CSSC above Junction | CSSC below Junction | Cal-Sag | Little Calumet River |
|---------------------------------|---------------------------|-----------------|--------------------------|------------------------|------------------------|---------|---------------------------------------|
| Swimming, diving or jumping | | | | | | | · · · · · · · · · · · · · · · · · · · |
| Skiing or Tubing Wading | | | <u>.</u> | | | | |
| Canoeing, sculling, or kayaking | | | | | | | |
| s ¹ Fishing | | | | | | 3 | |
| Other: | | | | | | | |
| Comments: | | | | | | | |
| | | | | | | | |
| Observer(s): | | | | | Date: | | |
| Spench | | | | | | | |

NDO PATROL:

DATE: 4-1205

FLOATABLES

If cleanup by Debris Control is advisable contact: Channel Maintenance Office: (708) 588-4040 Greg LaFlame - (708) 220-7143 Brian Kalada - (708) 380-9804

| CSO Lawrence Ave Inactive | | | Active |
|------------------------------|--------------------|---------|--------|
| S/B @ Dan Ryan South Bank | Active Inactive | Debris: | |

| TIME | LOCATION | DESCRIPTION (Type of Debris) Sanitary, Wind Blown, Dumped | | EST. AMOUNT OF DEBRIS | Photo # | Contact |
|------|-------------|--|--------------|--------------------------|------------|---------|
| 0938 | E . Ashlund | Mixed debnis | cops. Buttle | Ste Lace | | · |
| 1130 | contand | Same | | Med | | |
| 1210 | Foster | Sane | | Myd | | |
| | • | · | •• | | | |

Bridge and Bank Activity

| Location | Activity Observed | | | |
|-------------|---------------------------------|--|--|--|
| Bubblycreek | I campier west side | | | |
| FullenTon | Life Rive in water | | | |
| Location | -11legal Fleeting, Barge ID #'s | | | |
| | | | | |

Signature:_

| Activity | North Shore Channel | North Branch | Main and S. Branch | CSSC above Junction | CSSC below Junction | Cal-Sag | Little Calumet River |
|---------------------------------|---------------------------|---------------------------------------|--------------------------|------------------------|------------------------|---------|----------------------------|
| Swimming, diving or jumping | | | | | <u> </u> | | |
| Skiing or Tubing Wading | · | | | | | | |
| Canoeing, sculling, or kayaking | | · · · · · · · · · · · · · · · · · · · | | | | | |
| Fishing | | | | | | | |
| Other: | | | | | | | |
| Comments: | | • • | | | | • | |
| Observer(s): | | | | | Date: | | |

PATROL: SOUTH

DATE: 4.14-05

FLOATABLES

If cleanup by Debris Control is advisable contact: Channel Maintenance Office: (708) 588-4040 Greg LaFlame - (708) 220-7143 Brian Kalada - (708) 380-9804

| . [| CSO | Lawrence Ave. Active | | Racine Ave. Ac | tive |
|-----|-------|----------------------|----------|----------------|------|
| ` | | Inactive | | Inactive | |
| | S/B @ | Dan Ryan | Active | Debris: | |
| | South | Bank | Inactive | | |

| TIME | LOCATION | DESCRIPTION (Type of Debris) Sanitary, Wind Blown, Dumped | EST. AMOUNT OF DEBRIS | Photo # | Contact |
|------|----------|--|--------------------------|------------|---------|
| | | 1 | | | |
| | | N/A | | | |
| | | · , | | | |
| | • | | | | |

Bridge and Bank Activity

| Location | Activity Observed |
|----------|--------------------------------|
| | alla. |
| | 10110 |
| Location | Illegal Fleeting, Barge ID #'s |
| · | |

Signature:__

| North Shore Channel | North Branch | Main and S. Branch | CSSC above Junction | CSSC below Junction | Cal-Sag | Little Calumet River |
|---------------------------|-----------------|-------------------------------|---|--|---|---|
| | | | | | | |
| | | | NA | | | |
| | | | | | | · · · · · · · · · · · · · · · · · · · |
| · | | | | | | |
| | | | | | | |
| | | | | | | |
| , | | | | | | |
| Decree 4-14-05 | | | | | | |
| | Shore | Shore North Channel Branch | Shore North and S. Channel Branch Branch Image: Shore of the state of the s | Shore North and S. CSSC above Junction | Shore Channel North Branch and S. Branch CSSC above Junction CSSC below Junction Image: Shore Channel Image: Shore Branch Image: Shore Junction Image: Shore Junction Image: Shore Junction Image: Shore Junction Image: Shore Channel Image: Shore Junction Image: Shore Junction Image: Shore Junction Image: Shore Junction Image: Shore Image: S | Shore Channel North Branch and S. Branch CSSC above Junction CSSC below Junction Cal-Sag Image: Shore Channel Image: Shore Branch Image: Shore Junction Image: Cal-Sag Image: Shore Junction Image: Cal-Sag Image: Shore Channel Image: Cal-Sag Image: Cal-Sag Image: Cal-Sag Image: Cal-Sag Image: Cal-Sag Image: Cal-Sag Image: Cal-Sag Image: Cal-Sag Image: Cal-Sag Image: Cal-Sag Image: Cal-Sag Image: Cal-Sag Image: Cal-Sag Image: Cal-Sag Image: Cal-Sag Image: Cal-Sag Image: Cal-Sag Image: Cal-Sag Image: Cal-Sag Image: Cal-Sag Image: Cal-Sag Image: Cal-Sag Image: Cal-Sag Image: Cal-Sag Image: Cal-Sag Image: Cal-Sag Image: Cal-Sag Image: Cal-Sag Image: Cal-Sag Image: Cal-Sag Image: Cal-Sag Image: Cal-Sag Image: Cal-Sag Image: Cal-Sag Image: Cal-Sag Image: Cal-Sag Image: Cal-Sag Image: Cal-Sag Image: Cal-Sag Image: Cal-Sag Image: Cal-Sag Image: Cal-Sag Image: Cal-Sag Image: Cal-Sag Image: Cal-Sag Image: Cal-Sag Image: |

PATROL: NDU

DATE: 19.00

FLOATABLES

If cleanup by Debris Control is advisable contact: Channel Maintenance Office: (708) 588-4040 Greg LaFlame - (708) 220-7143 Brian Kalada - (708) 380-9804

| CSO | Lawrence Ave | Active | Racine Ave. | Active | |
|-------|--------------|----------|-------------|--------|------|
| | Inactive | . | Inactive | | |
| S/B @ | Dan Ryan | Active | Debris: | | |
| South | Bank | Inactive | | | |

| TIME | LOCATION | DESCRIPTION (Type of Debris) Sanitary, Wind Blown, Dumped | EST. AMOUNT OF DEBRIS | Photo # | Contact |
|------|----------|--|--------------------------|------------|---------|
| 0915 | western | Mixed delais | Lange | • | ······ |
| | | | | | |
| | | | | | |

Bridge and Bank Activity

| Location | Activity Observed | | | | |
|---------------|--------------------------------|--|--|--|--|
| Bubbly creek. | 1 Campea | | | | |
| Devon | 1 compar west sile | | | | |
| Location | Iflegal Fleeting, Barge ID #'s | | | | |
| | | | | | |

Signature:_

| Activity | North Shore Channel | North Branch | Main and S. Branch | CSSC above Junction | CSSC below Junction | Cal-Sag | Little Calumet River |
|--|---------------------------|-----------------|--------------------------|------------------------|------------------------|---------|----------------------------|
| Swimming, diving or jumping | | | | | | | |
| Skiing or Tubing Wading | | | | | | | |
| Canoeing, sculling, or kayaking Fishing | TH | | 41 | | | | |
| Other: | -111/1 | | - (| ······ | | | |
| Comments. | | - | | | | | |
| Observer(s): | | | | • | Date: | | |

PATROL: CSDU

DATE: 4.20 05

FLOATABLES

If cleanup by Debris Control is advisable contact: Channel Maintenance Office: (708) 588-4040 Greg LaFlame - (708) 220-7143 Brian Kalada - (708) 380-9804

| CSO | Lawrence Ave Inactive | e. Active | Racine Ave. Inactive | Active | |
|----------------|--------------------------|--------------------|-------------------------|--------|--|
| S/B @ South | Dan Ryan Bank | Active Inactive | Debris: | | |

| TIME | LOCATION | DESCRIPTION (Type of Debris) | EST. AMOUNT | Photo | Contact |
|------|----------|------------------------------|-------------|-------|---------|
| | | Sanitary, Wind Blown, Dumped | OF DEBRIS | # | |
| | | | | | |
| | | NUNY | | | |
| | | | | | |
| | • | | | | |

Bridge and Bank Activity

| Location | Activity Observed |
|----------|--------------------------------|
| | · · · · · |
| | |
| Location | Illegal Fleeting, Barge ID #'s |
| | |

Signature:_

.

| Activity | North Shore Channel | North Branch | Main and S. Branch | CSSC above | CSSC below Junction | · Cal-Sag | Little Calumet River |
|--|---------------------------|-----------------|--------------------------|------------|---------------------------------------|-----------|----------------------------|
| Swimming, diving or jumping | | | | | · · · · · · · · · · · · · · · · · · · | | |
| Skiing or Tubing | | | | | | | |
| Wading Canoeing, sculling, or kayaking | | | | | | | |
| Fishing | | | | | | 1 : | THE |
| Other: | | | | | | | |
| Comments: | | - , | | | | | |
| $ \square \square$ | | • | | | | • | |
| Observer(s): | | | | | Date: | | |

PATROL:

TRIP LOG

4-21-05 DATE :

FLOATABLES

If cleanup by Debris Control is advisable contact: Channel Maintenance Office: (708) 588-4040 Greg LaFlame - (708) 220-7143 Brian Kalada - (708) 380-9804

| | awrence Ave nactive | Active | Racine Ave. Inactive | Active | |
|----------------------|------------------------|--------------------|-------------------------|--------|--|
| S/B @ Da South Ba | - | Active Inactive | Debris: | | |

| TIME | LOCATION | DESCRIPTION (Type of Debris) Sanitary, Wind Blown, Dumped | EST. AMOUNT OF DEBRIS | Photo # | Contact |
|------|----------|--|--------------------------|------------|--|
| | | PODE | | | ······································ |
| | | | | | |
| | | | | | |
| | | | | | |

Bridge and Bank Activity

| Location | Activity Observed |
|---------------------------------------|---------------------------------------|
| | · · · · · · · · · · · · · · · · · · · |
| · · · · · · · · · · · · · · · · · · · | |
| | |
| Location | Illegal Fleeting, Barge ID #'s |

Signature:

Recreational Survey of Chicago Area Waterway System. (Enter approximate number seen.)

| Activity | North Shore Channel | North Branch | Main and S. Branch | CSSC above Junction | CSSC below Junction | Cal-Sag | Little Calumet River |
|---|---------------------------|-----------------|--------------------------|------------------------|------------------------|---------|----------------------------|
| Swimming, diving or jumping Skiing or Tubing | | | | | | • | |
| Wading | | | | | | | |
| Canoeing, sculling, or kayaking | | | | | | - 117 | |
| Fishing Other: | • | · | · · · · · | | | | |
| Comments: | | | · | | <u> </u> | | |
| , , | | • | | | | · . | |
| Observer(s): L. CONROY | | | | | Date: | | |

.

TRIP LOG

PATROL: North

DATE: -1-26-05

FLOATABLES

If cleanup by Debris Control is advisable contact: Channel Maintenance Office: (708) 588-4040 Greg LaFlame - (708) 220-7143 Brian Kalada - (708) 380-9804

| CSO | Lawrence Ave_Active | | Racine Ave. Active |
|-------|---------------------|------------|--------------------|
| | Inactive_/ | • | Inactive |
| S/B @ | Dan Ryan | Active | Debris: |
| South | Bank | Inactive_/ | NA |

| TIME | LOCATION | DESCRIPTION (Type of Debris) Sanitary, Wind Blown, Dumped | EST. AMOUNT OF DEBRIS | Photo # | Contact |
|------|----------|--|--------------------------|------------|---------|
| | | ~_N/A | | | |
| | | | | | |
| | | | | · . | |
| | | · · · · · · · · · · · · · · · · · · · | | | |

Bridge and Bank Activity

| Location | Activity Observed |
|----------|--------------------------------|
| | NONE |
| | |
| Location | Illegal Fleeting, Barge ID #'s |
| | NONE |

| Recreational Survey of (| Chicago Au | cea Water | | | approxima | 3 | seen.) |
|---|---------------------------|-----------------|--------------------------|------------|------------------------|---------------------------------------|---------------------------------------|
| Activity | North Shore Channel | North Branch | Main and S. Branch | CSSC above | CSSC below Junction | Cal-Sag | Little Calumet River |
| Swimming, diving or jumping Skiing or Tubing Wading | | | | | | · · · · · · · · · · · · · · · · · · · | · · · · · · · · · · · · · · · · · · · |

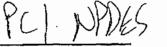
 \cap

1

| Wading Canoeing, sculling, or kayaking Fishing | 1 | | ····· | | : | |
|--|---|------|-------|------------------|-----|--|
| Other: | | | | | | |
| Comments: | | | | | • . | |
| Observer(s): | | | | Date: 41 - 76 | -05 | |

-





1-28-05 DATE :

L

FLOATABLES

If cleanup by Debris Control is advisable contact: Channel Maintenance Office: (708) 588-4040 Greg LaFlame - (708) 220-7143 Brian Kalada - (708) 380-9804

| CSO | Lawrence Ave | Active | Racine Ave. | Active | |
|-------|--------------|----------|-------------|--------|--|
| | Inactive | | Inactive | | |
| S/B @ | Dan Ryan | Active | Debris: | | |
| South | Bank | Inactive | | | |

| TIME | LOCATION | DESCRIPTION (Type of Debris) | EST. AMOUNT | Photo | Contact |
|------|----------|------------------------------|-------------|-------|---------|
| | | Sanitary, Wind Blown, Dumped | OF DEBRIS | # | |
| | | NONE | | | |
| | | | | | |
| | | | | | |
| | | | | | |

Bridge and Bank Activity

| Location | Activity Observed |
|----------|--------------------------------|
| | |
| | · · · |
| Location | Illegal Fleeting, Barge ID #'s |

Signature:_

| Activity | North Shore Channel | North Branch | Main and S. Branch | CSSC above Junction | CSSC below Junction | Cal-Sag | Little Calumet River | | | | |
|---|---------------------------|-----------------|--------------------------|------------------------|------------------------|---------|----------------------------|--|--|--|--|
| Swimming, diving or jumping Skiing or Tubing Wading Canoeing, sculling, or kayaking Fishing | | | | | | | | | | | |
| Other: | | | | | | | | | | | |
| Other: Comments: Observer(s): Date: | | | | | | | | | | | |

PATROL: CAL D.O. + NPDES TRIP LOG

DATE: 6-1-05

FLOATABLES

If cleanup by Debris Control is advisable contact: Channel Maintenance Office: (708) 588-4040 Greg LaFlame - (708) 220-7143 Brian Kalada - (708) 380-9804

| CSO Lawre Inact | ence Ave. A ive | Active | Racine Ave. Inactive | Active |
|---------------------------|--------------------|----------------|-------------------------|--------|
| S/B @ Dan 1 South Bank | - | tive active | Debris: | |

| TIME | LOCATION | DESCRIPTION (Type of Debris) Sanitary, Wind Blown, Dumped | EST. AMOUNT OF DEBRIS | Photo # | Contact | |
|------|----------|--|--------------------------|------------|---------|----|
| 0830 | HAKLEM | AUTOMOBILE IN THE CA | NAL CAU | ED K | lon - | |
| | | | | | Police | - |
| | | · · · · · · · · · · · · · · · · · · · | | | Ital | 2w |
| | | | | | | |

Bridge and Bank Activity

| Location | Activity Observed |
|----------|--------------------------------|
| | |
| | |
| Location | Illegal Fleeting, Barge ID #'s |

Signature:_____

| Recreational | Survey | of | Chicago | Area | Waterway | System. | (Enter | approximate | number | seen. |
|--------------|--------|----|---------|------|----------|---------|--------|-------------|--------|-------|
|--------------|--------|----|---------|------|----------|---------|--------|-------------|--------|-------|

| Activity | North Shore Channel | North Branch | Main and S. Branch | CSSC above Junction | CSSC below Junction | Cal-Sag | Little Calumet River |
|---|---------------------------|-----------------|--------------------------|------------------------|------------------------|------------|----------------------------|
| Swimming, diving or jumping | | | | | | | |
| Skiing or Tubing | | | | | | | |
| Wading Canoeing, sculling, or kayaking | | | | | | | |
| Fishing | | | | <u> </u> | | | 11 |
| Other: REC POAT | | | | | | NUT | 111 |
| Comments: | 04 | | | • | | | |
| Observer(s): | | | | | Date: | | <u> </u> |
| | | | | | | | |

PATROL:

ASSIST OR STANPBY REMOVAL OF CAM.

nouslos Con.

DATE: 06/02/05

FLOATABLES

If cleanup by Debris Control is advisable contact: Channel Maintenance Office: (708) 588-4040 Greg LaFlame - (708) 220-7143 Brian Kalada - (708) 380-9804

| CSO Lawrence Av | e. Active | Racine Ave. | Active |
|-----------------|-------------|-------------|--------|
| Inactive | | Inactive_v | |
| S/B @ Dan Ryan | Active | Debris: | |
| South Bank | Inactive_ 4 | | |

| TIME | | | LOCATION DESCRIPTION (Type of Debris) Sanitary, Wind Blown, Dumped | | EST. AMOUNT OF DEBRIS | | # | 11 1 12 | |
|------|--------|-----|--|----|--------------------------|-----------|---|---------|----------|
| 0915 | AUSTIN | Aue | CAR | iN | CIANAL | | | | Julion 1 |
| | | | | | <u> </u> | | | | |
| | | | | | | | | | |

Bridge and Bank Activity

| Location | Activity Observed |
|----------|--------------------------------|
| | |
| | |
| Location | Illegal Fleeting, Barge ID #'s |
| | |

Signature: Thomas Mallar

| Activity | North Shore Channel | North Branch | Main and S. Branch | CSSC above Junction | CSSC below Junction | Cal-Sag | Little Calumet River |
|---------------------------------|---------------------------|-----------------|--------------------------|------------------------|------------------------|---------|----------------------------|
| Swimming, diving or jumping | | | | | | · | |
| Skiing or Tubing Wading | | | | | | | <u> </u> |
| Canoeing, sculling, or kayaking | | | | | | | |
| Other: R.C. | | ; | | | | | // |
| Comments: | | | | | | | · · · |
| | | | | | | | |
| Observer(s): KUILAN | Debr | is One | | | Date: 06/02/ | 05 | |

| | 1081 | TI |
|---------|-----------|--------------|
| PATROL: | PETOD | · |
| | SUBSTRATE | INSTALLATTON |

DATE: 06/03/05

FLOATABLES

If cleanup by Debris Control is advisable contact: Channel Maintenance Office: (708) 588-4040 Greg LaFlame - (708) 220-7143 Brian Kalada - (708) 380-9804

| CSO | | | | Active |
|-------|----------|----------|----------|--------|
| | Inactive | • | Inactive | |
| S/B @ | Dan Ryan | Active | Debris: | |
| South | Bank | Inactive | | |

| TIME | LOCATION | DESCRIPTION (Type of Debris) Sanitary, Wind Blown, Dumped | EST. AMOUNT OF DEBRIS | Photo # | Contact |
|------|----------|--|--------------------------|------------|---------|
| | 20 | FLOMTADIES | | | |
| | | l | | | |
| | | · · · · · · · · · · · · · · · · · · · | | | |

Bridge and Bank Activity

| Location | Activity Observed |
|----------|---------------------------------------|
| | · · · · · · · · · · · · · · · · · · · |
| Location | Illegal Fleeting, Barge ID #'s |
| | . 1 |

Allau

| Activity | North Shore Channel | North Branch | Main and S. Branch | CSSC above Junction | CSSC below Junction | Cal-Sag | Little Calumet <u>River</u> |
|---|---------------------------|-----------------|--------------------------|------------------------|------------------------|---------|-----------------------------------|
| Swimming, diving or jumping Skiing or Tubing Wading Canoeing, sculling, or kayaking Fishing | | | | | | | |
| Other: <u>UEC.Preat</u> Comments: | | | · · · · | | | | |
| Observer(s): K.V.Ulan | | | | | Date: 06/03 | 8/05 | |

| PATROL: PC. 100- |
|------------------|
| |

DATE: 06/07/05

NORTH DOTNPIESDO

FLOATABLES

If cleanup by Debris Control is advisable contact: Channel Maintenance Office: (708) 588-4040 Greg LaFlame - (708) 220-7143 Brian Kalada - (708) 380-9804

| CSO | | | Racine Ave. Active |
|-------|------------|----------|--------------------|
| | Inactive 🗸 | | Inactive |
| S/B @ | Dan Ryan | Active | Debris: |
| South | Bank | Inactive | |

| TIME | LOCATION | DESCRIPTION (Type of Debris) Sanitary, Wind Blown, Dumped | EST. AMOUNT OF DEBRIS | Photo # | Contact |
|------|----------|--|--------------------------|------------|---------|
| 0850 | Com ED | WIND BLOWN SAN MANY | ZACres | NO | |
| | | | | | · |
| | | | | | |

Bridge and Bank Activity

| ting, Barge ID #'s |
|--------------------|
| 1 |

Signature:

| Activity | North Shore Channel | North Branch | Main and S. Branch | -CSSC-above Junction | CSSC below Junction | Cal-Sag | Little Calumet Risver |
|---|---------------------------|-----------------|--------------------------|-------------------------|------------------------|---------|-----------------------------|
| Swimming, diving or jumping Skiing or Tubing Wading Canoeing, sculling, or kayaking Fishing | | | | | | | |
| Other: Comments: | | | | | | | |
| Observer(s): Date: Date: | | | | | | | |

| A | TRIP | LOG |
|----------------|----------|-----|
| PATROL: PG 100 | | |
| SUBSTATE TO | LackPONT | |

DATE: 06/10/05

FLOATABLES

If cleanup by Debris Control is advisable contact: Channel Maintenance Office: (708) 588-4040 Greg LaFlame - (708) 220-7143 Brian Kalada - (708) 380-9804

.•

| CSO Lawrence Inactive | Ave. Active | Racine Ave. Active Inactive |
|------------------------------|--------------------|--------------------------------|
| S/B @ Dan Ryan South Bank | Active Inactive | Debris: |

| TIME | LOCATION | DESCRIPTION (Type of Debris) Sanitary, Wind Blown, Dumped | EST. AMOUNT OF DEBRIS | Photo # | Contact |
|------|------------------------|--|--------------------------|------------|---------|
| 0940 | SLIP A B LOCK PONT. | LINES (Broken) WOOD | SCATTENED | | |
| | | | | | |
| | • . | | - | | |

Bridge and Bank Activity

| Location | Activity Observed | | | |
|----------|---------------------------------------|--|--|--|
| | | | | |
| π | · · · · · · · · · · · · · · · · · · · | | | |
| Location | Illegal Fleeting, Barge ID #'s | | | |

Signature:

| Activity | North Shore Channel | | Main and S. Branch | -CSSC-above Junction | CSSC below | Cal-Sag | Little Calumet Raver |
|---|---------------------------|--|--------------------------|-------------------------|------------|---------|----------------------------|
| Swimming, diving or jumping Skiing or Tubing Wading Canoeing, sculling, or kayaking Fishing | | | | | | | |
| Other: <u>ACEC</u> . Comments: | | | | 1 | | · · | |
| Observer(s): K. VILLAM -06/10/05 | | | | | | | |

PATROL:

TRIP LOG

DATE: 06/15/04

AL SAG DO TNIDES DO

FLOATABLES

If cleanup by Debris Control is advisable contact: Channel Maintenance Office: (708) 588-4040 Greg LaFlame - (708) 220-7143 Brian Kalada - (708) 380-9804

÷

| CSO | Lawrence Ave | Active | Racine Ave. | Active |
|-------|--------------|----------|-------------|---------------------------------------|
| | Inactive | - | Inactive | · · · · · · · · · · · · · · · · · · · |
| S/B @ | Dan Ryan | Active | Debris: | |
| South | Bank | Inactive | | |

| TIME | LOCATION | DESCRIPTION (Type of Debris) Sanitary, Wind Blown, Dumped | EST. AMOUNT OF DEBRIS | Photo # | Contąct |
|-------|----------|--|--------------------------|------------|-----------|
| 09.50 | SAN SHIP | SOME CARP | SCATTONED | | |
| | CANIPI | | | | · · · · · |
| | | · · · · · · · · · · · · · · · · · · · | | | |
| | | | | | |

Bridge and Bank Activity

| Location | Activity Observed | | | |
|----------|--------------------------------|--|--|--|
| | · | | | |
| | | | | |
| Location | Illegal Fleeting, Barge ID #'s | | | |
| | $\sim 7 1$ | | | |

Signature: Sum Millar

| Activity | North Shore Channel | North Branch | Main and S. Branch | -CSSC above Junction | CSSC below Junction | Cal-Sag | Little Calumet River |
|---|---------------------------|-----------------|--------------------------|-------------------------|------------------------|---------|----------------------------|
| Swimming, diving or jumping Skiing or Tubing | | | | | | | X3 |
| Wading Canoeing, sculling, or kayaking | | | | | | | |
| Fishing | | | | | | 11 | |
| Other: Flec | | | | <u> </u> | <u> </u> | 11.11. | 111- |
| | | | | | | | |
| Observer(s): Date: 06/15/04 | | | | | | | |
| K. VILLANI | | | | | | 104 | |

| | ind - | |
|---------|-------|--|
| PATROL: | PCIDO | |

DATE: 06/16/05

SOUTH DO HAPDER DO

FLOATABLES

If cleanup by Debris Control is advisable contact: Channel Maintenance Office: (708) 588-4040 Greg LaFlame - (708) 220-7143 Brian Kalada - (708) 380-9804

| CSO Lawrence Av | e. Active | Racine Ave. Active | |
|-----------------|-----------|--------------------|--|
| Inactive | _ | Inactive | |
| S/B @ Dan Ryan | Active | Debris: | |
| South Bank | Inactive | | |

| TIME | LOCATION | DESCRIPTION (Type of Debris) Sanitary, Wind Blown, Dumped | EST. AMOUNT OF DEBRIS | Photo # | Contact |
|------|---------------------------------------|--|--------------------------|------------|---------|
| 0910 | WILLOW Springs Bridge | WOOD Branches RT. Disconding | ZCHORDS | NO | |
| | | | | | |
| | · · · · · · · · · · · · · · · · · · · | | | | |

Bridge and Bank Activity

| Location | Activity Observed |
|----------|--------------------------------|
| | |
| Location | Illegal Fleeting, Barge ID #'s |
| | |

Signature: NE en

| ne North nel Branch | and S. Branch | CSSC-above | CSSC below Junction | Cal-Sag | Little Calumet R iv er |
|---------------------------------------|------------------|------------|------------------------|---------|-------------------------------------|
| | | | | | |
| · · · · · · · · · · · · · · · · · · · | | | | | |
| | | 1 | | | 111 |
| | | | | 1411 11 | -1111 |
| | | | | | |
| | _: | | Date: 06/14 | 5/05 | |
| | | | | | |

| TRIP | LOG |
|------|-----|
|------|-----|

| PATROL: | PERO . |
|---------|----------|
| | DOOKSIDO |

DATE: 06/30/05

If cleanup by Debris Control is advisable contact: Channel Maintenance Office: (708) 588-4040 Greg LaFlame - (708) 220-7143 Brian Kalada - (708) 380-9804

| CSO. | Lawrence Ave | Active | Racine Ave. | Active |
|-------|--------------|----------|-------------|--------|
| | Inactive | - - | Inactive | |
| S/B @ | Dan Ryan | Active | Debris: | |
| South | Bank | Inactive | | |

| TIME | LOCATION | DESCRIPTION (Type of Debris) Sanitary, Wind Blown, Dumped | EST. AMOUNT OF DEBRIS | Photo # | Contạct |
|------|----------|--|--------------------------|------------|---------|
| 0800 | LANAMIE | OIL GLOBS - HONTING Dr. STRONT | SEATTONED | ŊО | |
| | | | | | · · · |
| | , | | | | |

Bridge and Bank Activity

| Location | Activity Observed | | | | |
|----------|--------------------------------|------|--|--|--|
| | | | | | |
| | | ···· | | | |
| Location | Illegal Fleeting, Barge ID #'s | | | | |
| | | | | | |

signature tun Ma.

| North Shore Channel | North Branch | Main —an d S. Branch | -CSSC-above - Junction | CSSC below | Cal-Sag | Little Calumet Rizver |
|---------------------------|------------------|---------------------------------------|--|---|---|--|
| | | | | | | |
| | | | | | | |
| | | | | | | |
| | | | | | | |
| | | | | | | |
| | | | | Date: 06/3 | 0/05 | |
| | Shore Channel | Shore North Channel Branch | Shore North and S. Channel Branch Branch Branch III Branch | Shore North and S. CSSC above Channel Branch Branch Junction | Shore North and S. CSSC above CSSC below Junction Junction Junction Junction Junction | Shore North and S. CSSC above CSSC below Channel Branch Junction Cal-Sag Junction Land Land Land Land Land Land Land |

TRIP LOG No. DO

PATROL:

DATE: 6-21-05

FLOATABLES

If cleanup by Debris Control is advisable contact: Channel Maintenance Office: (708) 588-4040 Greg LaFlame - (708) 220-7143 Brian Kalada - (708) 380-9804

| CSO Lawrence Ave | Active | Racine Ave. Active |
|------------------|------------|---------------------------------------|
| Inactive | | Inactive X |
| S/B @ Dan Ryan | Active | Debris: |
| South Bank | Inactive X | · · · · · · · · · · · · · · · · · · · |

| TIME | LOCATION | DESCRIPTION (Type of Debris) Sanitary, Wind Blown, Dumped | EST. AMOUNT OF DEBRIS | Photo # | Contact |
|-------|----------|--|--------------------------|------------|---------|
| 0900 | KEDZIE | GTORM DEBAIS WOOD PAPE | MED. | | · · |
| 0920 | BUBBLY | WIND BLOW + STORM - | 3M, | | |
| 10:30 | LASAUE | WIRDBLOWP | SM. | | |
| | | | · · | | |

Bridge and Bank Activity

| Location | Activity Observed |
|----------|--------------------------------|
| | |
| | |
| Location | Illegal Fleeting, Barge ID #'s |

Signature:_

| Activity | North Shore Channel | North Branch | Main and S. Branch | CSSC above Junction | CSSC below Junction | Cal-Sag | Little Calumet River |
|---|---------------------------|-------------------|--------------------------|------------------------|---------------------------------------|---------|----------------------------|
| Swimming, diving or jumping Skiing or Tubing Wading | | | | | · · · · · · · · · · · · · · · · · · · | | |
| Canoeing, sculling, or kayaking Fishing Other: Comments: | | !{#₩ [| <i> </i> [| _[14] | | : | |
| Observer(s): V, WORLOM | | | | | Date: | · . | |

PATROL: CAL D.O.

DATE: 6-22-05

FLOATABLES

If cleanup by Debris Control is advisable contact: Channel Maintenance Office: (708) 588-4040 Greg LaFlame - (708) 220-7143 Brian Kalada - (708) 380-9804

| CSO Lawrence A Inactive | ve. Active | Racine Ave. Active Inactive |
|------------------------------|--------------------|--------------------------------|
| S/B @ Dan Ryan South Bank | Active Inactive | Debris: |

| TIME | LOCATION | | DESCRIPTION (Type of Debris) Sanitary, Wind Blown, Dumped | EST. AMOUNT OF DEBRIS | Photo # | Contact |
|------|----------|----|--|--------------------------|------------|---------|
| | | | PONE | | | |
| | APROX | 10 | SCATTEREPCARP AT CAI | 5A6 | | |
| | | | JUNCT TO HAU | STED | | |
| | | | | | | |

Bridge and Bank Activity

| Location | Activity Observed | | | | |
|----------|---------------------------------------|--|--|--|--|
| | | | | | |
| | · · · · · · · · · · · · · · · · · · · | | | | |
| Location | Illegal Fleeting, Barge ID #'s | | | | |

Signature:_

| Activity | North Shore Channel | North Branch | Main and S. Branch | CSSC above Junction | CSSC below Junction | Cal-Sag | Little Calumet River | |
|---|---------------------------|-----------------|--------------------------|------------------------|------------------------|-----------|----------------------------|--|
| Swimming, diving or jumping Skiing or Tubing | | | | | | | | |
| Wading | | | | | | | | |
| Canoeing, sculling, or kayaking | | | | | | | | |
| Other: RLC POAT | | | - | - NU | | +774 7744 | | |
| Comments: | | | | | | | | |
| | | | | | | | | |
| Observer(s): Date: | | | | | | | | |
| | | • | | | | | | |

| TRIP I | LOG |
|--------|-----|
|--------|-----|

PATROL: PC SOUTH DO +NPDES DO

DATE: 06/23/05

FLOATABLES

If cleanup by Debris Control is advisable contact: Channel Maintenance Office: (708) 588-4040 Greg LaFlame - (708) 220-7143 Brian Kalada - (708) 380-9804

| CSO . | Lawrence Ave Inactive | Active | Racine Ave. Inactive | Active |
|-------|--------------------------|----------|-------------------------|--------|
| S/B @ | Dan Ryan | Active | Debris: | |
| South | Bank | Inactive | | |

| TIME | LOCATION | DESCRIPTION (Type of Debris) Sanitary, Wind Blown, Dumped | EST. AMOUNT OF DEBRIS | Photo # | Contact |
|------|----------|--|--------------------------|------------|---------|
| | | | | | |
| | | | | | |
| | | | | | |
| | | | | | |

Bridge and Bank Activity

| Location | Activity Observed |
|----------|--------------------------------|
| | |
| | |
| Location | Illegal Fleeting, Barge ID #'s |
| | |

Signature: Terre Millac.

| North Shore Channel | North Branch | Main and S. Branch | CSSC above Junction | CSSC below Junction | Cal-Sag | Little Calumet River |
|---------------------------|------------------|-------------------------------|--|---|--|--|
| | | | | | | |
| | | | | | | · |
| | | | | | | |
| | | | | • • • • • • • • • • • • • • • • • • • | 111 | ++++1 |
| | | | 11 | · | 14441 | HITTI |
| | | | | | | |
| Sig H | <u>C177</u> | ON | RUN | Some | CARP | |
| | | | | Date: | | |
| | | | | 06/2 | 3/05 | |
| | Shore Channel | Shore North Channel Branch | Shore North and S. Channel Branch Branch | Shore North Branch Branch Branch Junction Shore Branch Branch Junction | Shore Channel North Branch and S. Branch CSSC above Junction CSSC below Junction Image: Shore Channel Image: Shore Branch Image: Shore Junction Image: Shore Junction Image: Shore Junction Image: Shore Channel Image: Shore Junction Image: Shore Junction Image: Shore Junction Image: Shore Junction Image: Shore Image: Sho | Shore Channel North Branch and S. Branch CSSC above Junction CSSC below Junction Cal-Sag Image: Shore < |

| PATROL: | Be | + | | |
|---------|-------|----|---------|-----|
| | NONTH | סד | 1 NEDES | 700 |

DATE: 06 /05

If cleanup by Debris Control is advisable contact: Channel Maintenance Office: (708) 588-4040 Greg LaFlame - (708) 220-7143 Brian Kalada - (708) 380-9804

| CSO Lawrence Av | e. Active | Racine Ave. Active |
|-----------------|-----------|--------------------|
| Inactive_/ | <u> </u> | Inactive <u>/</u> |
| S/B @ Dan Ryan | Active | Debris: |
| South Bank | Inactive | |

| TIME | LOCATION | DESCRIPTION (Type of Debris) Sanitary, Wind Blown, Dumped | EST. AMOUNT OF DEBRIS | Photo # | Contact |
|------|------------|--|--------------------------|------------|---------------------------------------|
| 0845 | KODZIE AVE | Branches-CAMP-UIND BLOWN | 4 Acres | | • |
| | | | | | · · · · · · · · · · · · · · · · · · · |
| | | | | · . | |
| | | | | .* | • |

Bridge and Bank Activity

| | - | | | |
|---------|----------|------------------|-------------------------|--------------------------------|
| | | | • | |
| | | | | |
| Illegal | Fleeting | , Barge | ID #'s | |
| | Illegal | Illegal Fleeting | Illegal Fleeting, Barge | Illegal Fleeting, Barge ID #'s |

| Recreational Survey of (| Chicago An | rea Water | Signat way Syst | | approxima | te number | seen.) |
|---|---------------------------------------|-----------------|--------------------------|------------|---------------------------------------|-----------|---------------------------------------|
| Activity | North Shor e Channel | North Branch | Main and S. Branch | CSSC above | CSSC below Junction | Cal-Sag | Little Calumet River |
| Swimming, diving or jumping Skiing or Tubing Wading Canoeing, sculling, or kayaking Fishing Other: | | | | | · · · · · · · · · · · · · · · · · · · | | · · · · · · · · · · · · · · · · · · · |
| Comments: <u>FLOATSON - Ma</u> Observer(s): FUNDAN' D | nstzy ; | | <u>;</u> { (un | BIN | Date: | 3/0 Ś | |

PATROL: CSDU

DATE: 6.2900

FLOATABLES

If cleanup by Debris Control is advisable contact: Channel Maintenance Office: (708) 588-4040 Greg LaFlame - (708) 220-7143 Brian Kalada - (708) 380-9804

÷

| CSO I | Lawrence Ave | . Active | Racine Ave. | Active |
|---------|--------------|----------|-------------|--------|
| 3 | Inactive | | Inactive | |
| S/B @ 1 | Dan Ryan | Active | Debris: | |
| South 1 | Bank | Inactive | | |

| TIME | LOCATION | DESCRIPTION (Type of Debris) Sanitary, Wind Blown, Dumped | EST. AMOUNT OF DEBRIS | Photo # | Contact |
|------|----------|--|--------------------------|------------|---------|
| | | 100 C | | | |
| | | | | | |
| | • | · · · · · · | • | | |

Bridge and Bank Activity

| Location | Activity Observed | |
|----------|--------------------------------|---|
| | · · · | |
| | · · | |
| Location | Illegal Fleeting, Barge ID #'s | · |
| | | • |

Signature:_

| Activity | North Shore Channel | North Branch | Main and S. Branch | -CSSC above Junction | CSSC below Junction | Cal-Sag | Little Calumet River |
|---------------------------------|---------------------------|-----------------|--------------------------|---------------------------------------|------------------------|---------|----------------------------|
| Swimming, diving or jumping | | | | | | | |
| Skiing or Tubing Wading | | | | | | | |
| Canoeing, sculling, or kayaking | | | | | | /// | |
| Other: | | | | | | | |
| Comments: | 0 | | | | | | |
| Observer(s): | / | •••••• | | · · · · · · · · · · · · · · · · · · · | Date: | | |
| | | | | | | | |

PATROL: SOUTH D.D.

DATE: 6-30-05

FLOATABLES

If cleanup by Debris Control is advisable contact: Channel Maintenance Office: (708) 588-4040 Greg LaFlame - (708) 220-7143 Brian Kalada - (708) 380-9804

| CSO Lawrence Ave Inactive | Active | Racine Ave. Inactive | Active |
|------------------------------|--------------------|-------------------------|--------|
| S/B @ Dan Ryan South Bank | Active Inactive | Debris: | |

| TIME | LOCATION | DESCRIPTION (Type of Debris) Sanitary, Wind Blown, Dumped | EST. AMOUNT OF DEBRIS | Photo # | Contact |
|------|----------|--|--------------------------|------------|---------|
| 0400 | CENTRAL | SCATTERED SANITARY | 16. | | |
| | HAPLEM | 1/ | 17 | | |
| | | | | | |
| | • | · | | | |

Bridge and Bank Activity

| Location | Activity Observed |
|----------|--------------------------------|
| | |
| | · |
| Location | Illegal Fleeting, Barge ID #'s |

Signature:__

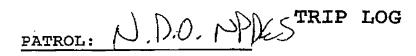
| - | Activity | North Shore Channel | North Branch | Main —and S. Branch | -CSSC-above Junction | CSSC below Junction | Cal-Sag | Little Calumet R a ver |
|---|--|--|-----------------|---------------------------|-------------------------|------------------------|---------|-------------------------------------|
| | Swimming, diving or jumping Skiing or Tubing Wading | | | | | | | |
| | Canoeing, sculling, or kayaking Fishing Other: PECBOAT | | | | | | | |
| | Comments: | | | | | Date: | | |
| | Observer(s): CONRDY | •••••••••••••••••••••••••••••••••••••• | | | | | | |

SIMENEY STEL. INV. FILE

METROPOLITAN WATER RECLAMATION DISTRICT Con GREATER CHICAGO INDUSTRIAL WASTE DIVISION

÷

| 2. PROGRAM NUMBER | | ECIA | | VESTIG. | | NCIDENT RE | EPORT | I. SPECIAL INVESTIGATION 05-168/2005-171 | NUMBER |
|---|--|----------|--------|--|------------------------------------|---|-------------------|---|--|
| 4673 | 6/20/05 | | | 11:30 a.m. | T RECEIVED | South | | 6. TYPE 4 - District M and | 10 |
| INITIAL | 7. MAIN OFFICE (NAME TTILE) | | | | 8. DISPATC | HER | 9. IWD (NAME | TITLE) [] DNA dy PCO III | |
| CONTACT | . IO. OTHER DNA | | | | _1 | | | | |
| II. RECEIVED BY (NAME TITLE) IWD Frank Kody PCO III | | | | | | 12 DISPATCHED TO (NA) Self-handled | ME TITLE) 🚺 DN | A | |
| ROUTING 13. DATE DISPATCHED DNA 14. TIN 6/20/05 11:3 | | | | | | 14. TIME DISPATCHED 11:30 A.M. | DNA | | |
| COMPLAINANT | David rang, CWAP Sevel Collici | | | | | | | | |
| D UNKNOWN | 400 E. 130 Street | OWN | | | | 13. PHONE DNA (773) 256-3663 | אייאאט 🛛 | | |
| | 19. DATE INCIDENT OCCURRED | UNKNOWN | 1. | | | 30. TIME INCIDENT OCCU Saturday, 6/18 an | | | |
| TYPEOF | 21. SEWER (STORM OR SANITARY) | DNA | | WATERWAY (DES al Say Chunnel approx | CRIBE) DNA timutely 1-mile west of | Harlem | 23. OTHER D | VA. | |
| POLLUTION OR-INCIDENT | 24 LOCATION OF INCIDENT Cal-sag Channel 1-mile wes | t of Har | lem (a | pprox. 8600 | west) in the vi | cinity of Edelweiss o | on the Park Co | ndo development in P | ulos Hills |
| | 25. TYPE OF FOLLUTION UNXNOWN More large, dead Carp than | | | | 26. QUAN | | | | |
| SOURCE | 37. GIVE NAME , ADDRESS, PHONE AND | | | | | | | | |
| B UNKNOWN | | | | | | | | | |
| | | | | - | | | | | |
| WITNESSES AND | 28. NAME | _ | ADDRE | | • | | AGENCY | PHONE NUM | BER |
| OTTLEH PERSONS | | | | Autobahn Dr ss | 1VC | | citizen AGENCY | PHONE NUM | BER |
| INTRATEWED | 30. NAME DNA | | ADDRE | | ••• | | AGENCY | PHONE NUM | BER |
| גאנו 🖸 | JL STATION SAMPLED DNA | DATE | | TIME | SAMPLER | SPECIFY PARAMETERS OB | TAINED | | 34 PHOTOS |
| EVIDENCE OBTAINED | J2. STATION SAMPLED DNA | DATE | | TIME | SAMPLER | SPECIFY PARAMETERS OB | TAINED | | I YES INO |
| □ yes ⊠ no | 33. STATION SAMPLED | DATE | | TIME | SAMPLER | SPECIFY PARAMETERS OF | TAINED | | 36 ATTACHED |
| AREAS AND | J7. NARRATIVE | | | | | | | <u> </u> | |
| ITEMS INSPECTED | 33. STATION SAMPLED DATE TWE SAMPLER SPECIFY PARAMETERS ÖBTAINED 36 ATTACHED 37. NARKATIVE 37. NARKATIVE | | | | | | | | of the Cal seen y large, e nt Water is that the is that the is that the is will give o alert us st he had due to rom their |
| 38. REVIEWED | | | 1 39 | SIGNED | Zull-1 | $-\frac{1}{\rho_{L_{\infty}}}$ | <u>n</u> | 624 | <u>ns</u> |
| 49. FIELD REPORT NUM | BER / / GET | | | ſ | un | <u>) 100</u> | 11 | | |
| | ER 61952 | | | | | * | | | |



DATE: /

If cleanup by Debris Control is advisable contact: Channel Maintenance Office: (708) 588-4040 Greg LaFlame - (708) 220-7143 Brian Kalada - (708) 380-9804

| CSO Lawrence A Inactive | / | Racine Ave. Active Inactive_X |
|------------------------------|--------|----------------------------------|
| S/B @ Dan Ryan South Bank | Active | _ Debris: |
| | | |

| TIME | LOCATION | DESCRIPTION (Type of Debris) Sanitary, Wind Blown, Dumped | EST. AMOUNT OF DEBRIS | Photo # | Contact |
|--------|----------|--|--------------------------|------------|---------|
| 0.90-5 | KEDZE | SANITARY + GARBAGE | £6 | | |
| 0940 | HALSTED | SANITARY + GANBAGE | MED | | |
| 1030 | KINZLY | Bottles, cupstpaper | Towarsa M | | • |
| | - | | | <u> </u> | |

Bridge and Bank Activity

| Location | Activity Observed |
|----------|---------------------------------------|
| | · · · · · · · · · · · · · · · · · · · |
| | . · |
| Location | Illegal Fleeting, Barge ID #'s |

. .

| Recreational Survey of (| Chicago A: | rea Water | Signat way Syst | | approxima | te number | seen.) |
|---|---------------------------|---------------------------------------|---------------------------------------|------------------------|------------------------|-----------|----------------------------|
| Activity | North Shore Channel | North Branch | Main and S. Branch | CSSC above Junction | CSSC below Junction | Cal-Sag | Little Calumet River |
| Swimming, diving or jumping Skiing or Tubing Wading Canoeing, sculling, or kayaking Fishing Other: | | _1A | 1 | | | | |
| Comments: Observer(s): CONDE | M | · · · · · · · · · · · · · · · · · · · | , , , , , , , , , , , , , , , , , , , | | Date: | · | |

PATROL: 100 CAL SAG DO. STURY DATE: 7- 6

FLOATABLES

If cleanup by Debris Control is advisable contact: Channel Maintenance Office: (708) 588-4040 Greg LaFlame - (708) 220-7143 Brian Kalada - (708) 380-9804

| CSO | Lawrence Ave. Active | | Racine Ave. | Active | | |
|-------|----------------------|----------|-------------|--------|---|--|
| | Inactive | | Inactive | | | |
| S/B @ | Dan Ryan | Active | Debris: | | | |
| South | Bank | Inactive | | | • | |

| TIME | LOCATION | DESCRIPTION (Type of Debris) Sanitary, Wind Blown, Dumped | EST. AMOUNT OF DEBRIS | Photo # | Contact |
|------|----------|--|--------------------------|------------|---------|
| | • | | | u | |
| E | | NONE | | - | |
| | | | | | |
| | | | | | |

Bridge and Bank Activity

| Location | Activity Observed |
|----------|--------------------------------|
| | • |
| Location | Illegal Fleeting, Barge ID #'s |
| | |

Signature:_

| Activity | . North Shore Channel | North Branch | Main and S. Branch | CSSC above Junction | CSSC below Junction | Cal-Sag | Little Calumet River |
|---|-----------------------------|-----------------|--------------------------|------------------------|------------------------|---------|----------------------------|
| Swimming, diving or jumping Skiing or Tubing Wading Canoeing, sculling, or kayaking Fishing Other: | | | | | | | |
| Comments: Observer(s): | J.S | olozo | | | Date: 7- | 12 | |

PATROL: FJSH SHOCKING CENTRAL AUE NSC

DATE: 7-2-05

FLOATABLES

If cleanup by Debris Control is advisable contact: Channel Maintenance Office: (708) 588-4040 Greg LaFlame - (708) 220-7143 Brian Kalada - (708) 380-9804

| CSO | Lawrence Ave | e. Active | Racine Ave. | Active |
|-------|--------------|-----------|-------------|--------|
| | Inactive 🔨 | | Inactive | |
| S/B @ | Dan Ryan | Active | Debris: | |
| South | Bank | Inactive | | |

| TIME | LOCATION | DESCRIPTION (Type of Debris) Sanitary, Wind Blown, Dumped | EST. AMOUNT OF DEBRIS | Photo # | Contact |
|------|----------|--|--------------------------|------------|---------|
| | | | | | |
| | | NOUT | | | |
| | | | | | |
| | | | | | |

Bridge and Bank Activity

| Location | Activity Observed |
|----------|--------------------------------|
| | |
| | |
| Location | Illegal Fleeting, Barge ID #'s |

Signature:_

| Activity | North Shore Channel | North Branch | Main and S. Branch | CSSC above Junction | CSSC below Junction | Cal-Sag | Little Calumet River |
|---|---------------------------|-----------------|--------------------------|------------------------|------------------------|---------|----------------------------|
| Swimming, diving or jumping Skiing or Tubing Wading | | | | | | | |
| Canoeing, sculling, or kayaking Fishing | V | | | | | | |
| Other: Comments: | | | | <u> </u> | | 1 | |
| Observer(s): Date: Julie J. Jolazon 2-7-05 | | | | | | | |

PATROL: PC.100

DATE: 07/07/05-

FLOATABLES

If cleanup by Debris Control is advisable contact: Channel Maintenance Office: (708) 588-4040 Greg LaFlame - (708) 220-7143 Brian Kalada - (708) 380-9804

.`

| | Lawrence Ave. Active Inactive | | Racine Ave. Active Inactive |
|----------------------|----------------------------------|--------------------|--------------------------------|
| S/B @ Da South Ba | - . | Active Inactive | Debris: |

| TIME | LOCATION | DESCRIPTION (Type of Debris) Sanitary, Wind Blown, Dumped | EST. AMOUNT OF DEBRIS | Photo # | Contact |
|------|----------|--|--------------------------|------------|---------|
| 0900 | COMED. | DLOATSOM, WOOD, Brandfors | 2 peres | 140 | NONE |
| | | | | | |
| | | | | | |
| | | | | | |

Bridge and Bank Activity

| Location | Activity Observed |
|----------|--------------------------------|
| | • |
| | |
| Location | Illegal Fleeting, Barge ID #'s |
| | |

Signature: // us

| Activity | North Shore Channel | North Branch | Main —and S. —Branch | -CSSC above Junction | CSSC below Junction | Cal-Sag | Little Calumet Riger |
|--|---------------------------|-----------------|----------------------------|-------------------------|------------------------|----------|----------------------------|
| Swimming, diving or jumping Skiing or Tubing Wading . Canoeing, sculling, or kayaking | | | | | | | |
| Other: Comments: | | | × | | | | |
| Observer(s): | | | | | Date: 07/07/0 | <u> </u> | |

PATROL: North DorNPCS

DATE: OTH 2B-112/05

FLOATABLES

If cleanup by Debris Control is advisable contact: Channel Maintenance Office: (708) 588-4040 Greg LaFlame - (708) 220-7143 Brian Kalada - (708) 380-9804

| CSO Lawrence Ave | Active | Racine Ave. Active |
|------------------|----------|--------------------|
| Inactive 🗸 | | Inactive |
| S/B @ Dan Ryan | Active | Debris: |
| South Bank | Inactive | |

| TIME | LOCATION | DESCRIPTION (Type of Debris) Sanitary, Wind Blown, Dumped | EST. AMOUNT OF DEBRIS | Photo # | Contact |
|------|--------------|--|--------------------------|------------|---------|
| 1020 | LINDIE Brite | WIND BLANN WOOD LINE FISH | 50 × 100 | NO | |
| | ARMATAGE | WIND BLOWN | 10 120 | AD | |
| | | · · · · · · · · · · · · · · · · · · · | | | |
| | | | · · · · | | |

Bridge and Bank Activity

| Location | Activity Observed |
|----------|--------------------------------|
| | · · |
| | |
| Location | Illegal Fleeting, Barge ID #'s |
| | |

Signature:_ 7-

| Activity | North Shore Channel | North Branch | Main and S. Branch | CSSC above Junction | CSSC below Junction | Cal-Sag | Little Calumet / River |
|---|---------------------------|-----------------|--------------------------|------------------------|------------------------|---------|------------------------------|
| Swimming, diving or jumping Skiing or Tubing Wading Canoeing, sculling, or kayaking Fishing Other: RCLOM | | /I | | | | | / |
| Observer(s): | | | | | Date: | 25 | |

PATROL: CALD.O. NPDES TRIP LOG

DATE: 7-13-05

If cleanup by Debris Control is advisable contact: Channel Maintenance Office: (708) 588-4040 Greg LaFlame - (708) 220-7143 Brian Kalada - (708) 380-9804

| CSO | Lawrence Ave. Active | | Racine Ave. | Active |
|-------|----------------------|----------|-------------|--------|
| | Inactive | • | Inactive | |
| S/B @ | Dan Ryan | Active | Debris: | |
| South | Bank | Inactive | | |

| TIME | LOCATION | DESCRIPTION (Type of Debris) Sanitary, Wind Blown, Dumped | EST. AMOUNT OF DEBRIS | Photo # | Contact |
|------|----------|--|--------------------------|------------|---------|
| | | NONE | | | |
| | | | | | |
| | | | | | |
| | | · | | | |

Bridge and Bank Activity

| Activity Observed |
|--------------------------------|
| Illegal Fleeting, Barge ID #'s |
| |

Signature:_

| Activity | North Shore Channel | North Branch | Main and S. Branch | CSSC above Junction | CSSC below Junction | Cal-Sag | Little Calumet River |
|---------------------------------|---------------------------|---------------------------------------|--------------------------|------------------------|------------------------|----------|----------------------------|
| Swimming, diving or jumping | | | | | | | |
| Skiing or Tubing Wading | | · | | · · · | | | |
| Canoeing, sculling, or kayaking | | | | | | | NU |
| Other: | | | | | | | |
| Comments: | | · · · · · · · · · · · · · · · · · · · | | | | <u> </u> | |
| | | | | | | | |
| Observer(s)k . ODRO1 | | | | | Date: | | |

PATROL: 70100 S.DO

DATE: 07/14/05

FLOATABLES

If cleanup by Debris Control is advisable contact: Channel Maintenance Office: (708) 588-4040 Greg LaFlame - (708) 220-7143 Brian Kalada - (708) 380-9804

| CSO | Lawrence Ave | Active | Racine Ave. Active |
|-------|--------------|----------|--------------------|
| | Inactive | - | Inactive V |
| S/B @ | Dan Ryan | Active | Debris: |
| South | Bank | Inactive | |

| TIME | LOCATION | DESCRIPTION (Type of Debris) Sanitary, Wind Blown, Dumped | EST. AMOUNT OF DEBRIS | Photo # | Contact |
|------|----------|--|--------------------------|------------|---------|
| | | NO Debris | | | |
| | | | | | · |
| | | ¢ | | | |
| | | | | | |

Bridge and Bank Activity

| Location | Activity Observed |
|----------|--------------------------------|
| | |
| | |
| | · . |
| Location | Illegal Fleeting, Barge ID #'s |

Signature:__

| Activity | North Shore Channel | North Branch | Main and S. Branch | CSSC above Junction | CSSC below Junction | Cal-Sag | Little Calumet River |
|---|---------------------------|-----------------|--------------------------|------------------------|------------------------|---------|----------------------------|
| Swimming, diving or jumping | | | | | | | |
| Skiing or Tubing | . <u> </u> | | | | | | |
| Wading Canoeing, sculling, or kayaking | | | | | | | |
| Other: Dic Estat | | | (1)[| 11 | | | |
| Comments: | | | | | | | |
| | | | | | | | |
| Observer(s): KVillar | | | | | Date: | 4/05 | |

DATE: 7-18-05

PATROL: FISH SHOCK GRAND LOG

FLOATABLES

If cleanup by Debris Control is advisable contact: Channel Maintenance Office: (708) 588-4040 Greg LaFlame - (708) 220-7143 Brian Kalada - (708) 380-9804

| CSO | Lawrence Ave Inactive | Active | Racine Ave. Active |
|-------|--------------------------|----------|--------------------|
| S/B @ | Dan Ryan | Active | Debris: |
| South | Bank | Inactive | |

| TIME | LOCATION | DESCRIPTION (Type of Debris) Sanitary, Wind Blown, Dumped | EST. AMOUNT OF DEBRIS | Photo # | Contact |
|------|----------|--|--------------------------|------------|---------|
| | | Pape | | | • |
| | | | | | |
| | | | | | · . |

Bridge and Bank Activity

| Location | Activity Observed |
|----------|---------------------------------------|
| | |
| | · · · · · · · · · · · · · · · · · · · |
| | · · |
| Location | Illegal Fleeting, Barge ID #'s |

| Signature: Recreational Survey of Chicago Area Waterway System. (Enter approximate number seen.) | | | | | seen.) | | |
|--|---------------------------|-----------------|--------------------------|------------------------|------------------------|---------|----------------------------|
| Activity | North Shore Channel | North Branch | Main and S. Branch | CSSC above Junction | CSSC below Junction | Cal-Sag | Little Calumet River |
| Swimming, diving or jumping Skiing or Tubing Wading Canoeing, sculling, or kayaking | | | | | | • | |
| Other: Comments: | | <u>_</u> | | | | : | |
| Observer(s): L, CONRO | 4 | · · · | ۰ | | Date: | | |

PATROL: N.D.D.

DATE: 7-19-05

FLOATABLES

If cleanup by Debris Control is advisable contact: Channel Maintenance Office: (708) 588-4040 Greg LaFlame - (708) 220-7143 Brian Kalada - (708) 380-9804

| CSO Lawrence Av | e. Active | Racine Ave. | Active |
|-----------------|-----------------|-------------|--------|
| Inactive X | •••• | Inactive V | • |
| S/B @ Dan Ryan | Active | Debris: | |
| South Bank | Inactive $V_{}$ | | |

| TIME | LOCATION | DESCRIPTION (Type of Debris) Sanitary, Wind Blown, Dumped | EST. AMOUNT OF DEBRIS | Photo # | Contact |
|------|--|--|--------------------------|------------|----------------------|
| | KINZIE BAder DOWN STREAM LEFT BANK | WIND BLOWN-LINE- | 100 × 100 | NO | |
| 0950 | OHO Sn Bridge | TAMP RASTIC | | No | AL. T Debris BOAT |
| P40 | Ash LOWD Prilye | LOG WIND BLOWN | 30 Loy Debris | NO | |

Bridge and Bank Activity

| Location | Activity Observed |
|----------|---------------------------------------|
| | |
| | |
| Location | Illegal Fleeting, Barge ID #'s |
| | · · · · · · · · · · · · · · · · · · · |

| | | | Signat | | | | U |
|---|---------------------------|-----------------|--------------------------|------------------------|------------------------|-----------|----------------------------|
| Recreational Survey of (| Chicago A | rea Water | way Syst | em. (Enter | r approxíma | te number | seen.) |
| Activity | North Shore Channel | North Branch | Main and S. Branch | CSSC above Junction | CSSC below Junction | Cal-Sag | Little Calumet River |
| Swimming, diving or jumping Skiing or Tubing Wadi ng | | | | | i | | |
| Canoeing, sculling, or kayaking Fishing | | 777777777777 | | | | : | ** |
| Comments: | | | | <u> </u> | | | |
| Observer(s): | | | • | | Date: | | |
| K, VILLAR | 1 | | | · | | <u> </u> | |

| | 11.01.001 | TRIP LOG | |
|---------|-----------|-------------------------|--|
| PATROL: | FISHSHOU | TOUTHY CENTRAYOAKTON | |
| | NISC. | CENTRA YOAK TON | |

DATE: 7-20-05

If cleanup by Debris Control is advisable contact: Channel Maintenance Office: (708) 588-4040 Greg LaFlame - (708) 220-7143 Brian Kalada - (708) 380-9804

| CSO | Lawrence Aye | Active | Racine Ave. | Active |
|-------|--------------|------------|-------------|--------|
| | Inactive | - <u>·</u> | Inactive | • |
| S/B @ | Dan Ryan | Active | Debris: | |
| South | Bank | Inactive | | |

| TIME | LOCATION | DESCRIPTION (Type of Debris) Sanitary, Wind Blown, Dumped | EST. AMOUNT OF DEBRIS | Photo # | Contact |
|------|----------|--|--------------------------|------------|---------|
| 6745 | 612A07) | WOOD + WEEDS | SM. | | - |
| | | | | | |
| | | | | | |
| | | | | | |

Bridge and Bank Activity

| Location | Activity Observed |
|----------|---------------------------------|
| | |
| | |
| Location | Illegal Fleeting, Barge ID #'s |
| • | · · · · · · · · · · · · · · · · |

| Sig | nat | ure | |
|-----|-----|-----|--|
|-----|-----|-----|--|

| Activity | North Shore Channel | North Branch | Main and S. Branch | CSSC above Junction | CSSC below Junction | Cal-Sag | Little Calumet River |
|---------------------------------|---------------------------|---------------------------------------|--------------------------|------------------------|------------------------|---------|----------------------------|
| Swimming, diving or jumping | | | | | · · · · · · | | |
| Skiing or Tubing | | | · | | | | • |
| Wading | | · · · · · · · · · · · · · · · · · · · | | | | | |
| Canoeing, sculling, or kayaking | i | | | | | | |
| · Fishing | | | | | | | |
| Other: | | L. | | | | | |
| Comments: | | | | | | | |
| | ~ | | | | | | |
| Observer(s): | loy | | | | Date: | | |

| PATROL: | PC | 100 | |
|---------|----|-----|--|
| 57 | 20 | | |

DATE: JULY 21, 2005

FLOATABLES

If cleanup by Debris Control is advisable contact: Channel Maintenance Office: (708) 588-4040 Greg LaFlame - (708) 220-7143 Brian Kalada - (708) 380-9804

| CSO | Lawrence Ave | Active | Racine Ave. Active |
|-------|--------------|----------|--------------------|
| • . | Inactive | - | Inactive <u>V</u> |
| S/B@ | Dan Ryan | Active | Debris: |
| South | Bank | Inactive | |

| TIME | LOCATION | DESCRIPTION (Type of Debris) Sanitary, Wind Blown, Dumped | EST. AMOUNT OF DEBRIS | Photo # | Contact |
|------|----------|--|--------------------------|------------|---------|
| 0845 | Cones | WIND BLOOD TIMber etc | 100 y XX X YD | NO | |
| | | | | | |
| | | | | | |
| | | | | | |

Bridge and Bank Activity

| Location | Activity Observed |
|----------|---------------------------------------|
| | · · · · · · · · · · · · · · · · · · · |
| Location | Illegal Fleeting, Barge ID #'s |

| Signature: |
|------------|
|------------|

| Activity | North Shore Channel | North Branch | Main and S. Branch | CSSC above Junction | CSSC below Junction | Cal-Sag | Little Calumet River |
|---|---------------------------|-----------------|--------------------------|------------------------|------------------------|---------|----------------------------|
| Swimming, diving or jumping Skiing or Tubing Wading | | | | | · | | |
| Canoeing, sculling, or kayaking Other: | | | 111) | F | | | |
| Comments: | | | | | | | |
| Observer(s): K-Villa | ú | | | | Date: 07/2, | 1/05 | |

| | 6.0 | 111-11 | TOUT | LOG |
|---------|-----|--------|-------|-----|
| PATROL: | MSH | SHOCK | TOUMY | |
| | | NSĊ | | |

DATE: 7-21-05

If cleanup by Debris Control is advisable contact: Channel Maintenance Office: (708) 588-4040 Greg LaFlame - (708) 220-7143 Brian Kalada - (708) 380-9804

| CSO | Lawrence Ave | Active | Racine Ave. | Active | | |
|-------|--------------|----------|-------------|--------|---|--|
| | Inactive X | | Inactive | | • | |
| S/B @ | Dan Ryan | Active | Debris: | | | |
| South | Bank | Inactive | | | | |

| TIME | LOCATION | DESCRIPTION (Type of Debris) Sanitary, Wind Blown, Dumped | EST. AMOUNT OF DEBRIS | Photo # | Contact |
|------|----------|--|--------------------------|------------|---------|
| 0749 | 5 KINZIE | VEGETATION LEAVES GARBI | | | · |
| 0750 | HALSTED. | SAD MARY VEGETATION | SCATTERED | | |
| | 10 | | | - | |
| | DIVER | 564 | · · | | |

Bridge and Bank Activity

| Location | Activity Observed |
|----------|--------------------------------|
| | |
| | |
| Location | Illegal Fleeting, Barge ID #'s |

.

| Recreational Survey of (| Chicago Au | rea Water | Sign at way Syst | | r approxima | te number | seen.) |
|---|---------------------------|-----------------|---------------------------------------|------------------------|------------------------|-----------|----------------------------|
| Activity | North Shore Channel | North Branch | Main and S. Branch | CSSC above Junction | CSSC below Junction | Cal-Sag | Little Calumet River |
| Swimming, diving or jumping Skiing or Tubing Wading Canoeing, sculling, or kayaking Fishing | | #41 | · · · · · · · · · · · · · · · · · · · | | · · · | | |
| Other: Comments: Observer(s): LONH |)4 | | | | Date: | | |



PATROL: DIGADUE TO LARAMIE POCK

FLOATABLES

If cleanup by Debris Control is advisable contact: Channel Maintenance Office: (708) 588-4040 Greg LaFlame - (708) 220-7143 Brian Kalada - (708) 380-9804

| CSO Lawrence Ave. Active Inactive | Racine Ave. Active |
|--|--------------------|
| S/B @ Dan Ryan Active South Bank Inactive | Debris: |

| TIME | LOCATION | | ION (Type o Wind Blown, | | EST. AMOUNT OF DEBRIS | Photo # | Contact |
|------|----------|----------|---------------------------------------|--------|--------------------------|------------|---------|
| 0900 | HALSTED | SADITALZ | DEB1415. | GARBAG | e :5M; | | • |
| | | | | | | | |
| | | | · · · · · · · · · · · · · · · · · · · | | | | |
| | | | | | | | • |

Bridge and Bank Activity

| ····· |
|-------|
| |
| #'s |
| |
| |

| Recreational Survey of (| Chicago Au | rea Water | Signat way Syst | | r approxima | te number | seen.) |
|---|---------------------------|-----------------|--------------------------|------------------------|------------------------|-----------|----------------------------|
| Activity | North Shore Channel | North Branch | Main and S. Branch | CSSC above Junction | CSSC below Junction | _Cal-Sag | Little Calumet River |
| Swimming, diving or jumping Skiing or Tubing Wading Canoeing, sculling, or kayaking Fishing Other: | | | | | | | |
| Comments: Observer(s): | Y | · · | | | Date: | - | |

PATROL: 100

DATE: 7-26

RISK ASSESSMONT STUDY CALUMET

FLOATABLES

If cleanup by Debris Control is advisable contact: Channel Maintenance Office: (708) 588-4040 Greg LaFlame - (708) 220-7143 Brian Kalada - (708) 380-9804

| CSO Lawrence Ave Inactive | Active | Racine Ave. Inactive | Active_ | |
|------------------------------|--------------------|-------------------------|---------|--|
| S/B @ Dan Ryan South Bank | Active Inactive | Debris: | | |

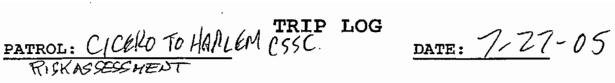
| TIME | LOCATION | DESCRIPTION (Type of Debris) Sanitary, Wind Blown, Dumped | EST. AMOUNT OF DEBRIS | Photo # | Contact |
|------|----------|--|--------------------------|------------|---------|
| | | | | | |
| | | NONE | | | |
| | | | | | |
| | | | | | |

Bridge and Bank Activity

| Location | Activity Observed | | | | | |
|----------|-------------------|-------------------------------|--|--|--|--|
| | | | | | | |
| Location | I | llegal Fleeting, Barge ID #'s | | | | |

Signature:_

| Activity | North Shore Channel | North Branch | Main and S. Branch | CSSC above Junction | CSSC below Junction | Cal-Sag | Little Calumet River |
|--|---------------------------|-----------------|--------------------------|------------------------|------------------------|---------|----------------------------|
| Swimming, diving or jumping Skiing or Tubing | | | | | | | |
| Wading Canoeing, sculling, or kayaking Fishing | | | | | | 1-1-1 | |
| Other: | | | | | | | |
| Comments: | | | | | | | |
| Observer(s): Date: Date: 7-26 | | | | | | | |
| 1 | * | | | | | | |



If cleanup by Debris Control is advisable contact: Channel Maintenance Office: (708) 588-4040 Greg LaFlame - (708) 220-7143 Brian Kalada - (708) 380-9804

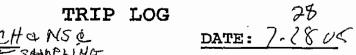
| CSO | Lawrence Ave. Active | | Racine Ave. | Active | |
|-------|----------------------|----------|-------------|--------|-----|
| | Inactive | | Inactive | | . (|
| S/B @ | Dan Ryan | Active | Debris: | | |
| South | Bank | Inactive | | | |

| TIME | LOCATION | DESCRIPTION (Type of Debris) Sanitary, Wind Blown, Dumped | EST. AMOUNT OF DEBRIS | Photo # | Contact |
|------|----------|--|--------------------------|------------|---------|
| | | NODE | | | |
| | | | | | |
| | | · · · · · · · · · · · · · · · · · · · | | | ` |
| | • | | | | |

Bridge and Bank Activity

| Location | Activity Observed |
|----------|---------------------------------------|
| | · · · · · · · · · · · · · · · · · · · |
| | · · · · · · · · · · · · · · · · · · · |
| Location | Illegal Fleeting, Barge ID #'s |

| Recreational Survey of (| Chicago Ai | rea Water | Signat way Syst | | r approxima | te number | seen.) |
|---|---------------------------|-----------------|---------------------------|-------------------------|------------------------|-----------|-----------------------------|
| Activity | North Shore Channel | North Branch | Main and S. Branch | -CSSC above Junction | CSSC below Junction | Cal-Sag | Little Calumet Risver |
| Swimming, diving or jumping Skiing or Tubing Wading Canoeing, sculling, or kayaking Fishing Other: | | | | | | | |
| Comments: Observer(s): LONROY | 1 | | | | Date: | | |



PATROL: MORTH BRANCHONSE ASSESMIENT SAMPLING

FLOATABLES

If cleanup by Debris Control is advisable contact: Channel Maintenance Office: (708) 588-4040 Greg LaFlame - (708) 220-7143 Brian Kalada - (708) 380-9804

| CSO | Lawrence Ave | Active | Racine Ave. Active |
|-------|--------------|----------|--------------------|
| | Inactive | | Inactive_/ |
| S/B @ | Dan Ryan | Active | Debris: |
| South | Bank | Inactive | |

| TIME | LOCATION | DESCRIPTION (Type of Debris) Sanitary, Wind Blown, Dumped | EST. AMOUNT OF DEBRIS | Photo # | Contact |
|------|----------|--|--------------------------|------------|---------|
| 0945 | Nals7.ed | MAN Lebris | Mech | | |
| 1015 | Antry K | Same | Med | | |
| | • | · · · · · · · · · · · · · · · · · · · | | | |
| | | | | | • |

Bridge and Bank Activity

| Location | Activity Observed |
|----------|---------------------------------------|
| | · · · · · · · · · · · · · · · · · · · |
| | |
| Location | Illegal Fleeting, Barge ID #'s |

Signature:_

. .

| Activity | North Shore Channel | North Branch | Main and S. Branch | CSSC above Junction | CSSC below Junction | Cal-Sag | Little Calumet River |
|---------------------------------|---------------------------|-----------------|--|------------------------|------------------------|---------|----------------------------|
| Swimming, diving or jumping | | | | | | | , |
| Skiing or Tubing Wading | | | ······································ | | | | |
| Canoeing, sculling, or kayaking | 1111 | 8/8 | | | | | |
| Other: | | | | | · | ; | |
| Comments: | | | | | | | |
| | | | | | | | |
| Observer(s): | | | , | . 1 | Date: | | |
| 1 thy | <u> </u> | Sand | rik | | | | |

PATROL: RISK AGESHEDT

DATE: 8-1-05

If cleanup by Debris Control is advisable contact: Channel Maintenance Office: (708) 588-4040 Greg LaFlame - (708) 220-7143 Brian Kalada - (708) 380-9804

| CSO | Lawrence Ave. Active | | Racine Ave. | Active |
|-------|----------------------|----------|-------------|--------|
| | Inactive | <u> </u> | Inactive | |
| S/B @ | Dan Ryan | Active | Debris: | |
| South | Bank | Inactive | | |

| TIME | LOCATION | DESCRIPTION (Type of Debris) Sanitary, Wind Blown, Dumped | EST. AMOUNT OF DEBRIS | Photo # | Contact |
|------|----------|--|--------------------------|------------|---------|
| | | | | | |
| | | DONE | | | |
| | | | | | |
| | | | | | - |

Bridge and Bank Activity

| Location | Activity Observed |
|----------|--------------------------------|
| | NONE |
| | |
| Location | Illegal Fleeting, Barge ID #'s |

Signature:_

| Activity | North Shore Channel | North Branch | Main and S. Branch | CSSC above Junction | CSSC below Junction | Cal-Sag | Little Calumet River |
|---|---------------------------|-----------------|--------------------------|------------------------|------------------------|---------|----------------------------|
| Swimming, diving or jumping Skiing or Tubing Wading Canoeing, sculling, or kayaking Fishing | | | ROPE | | · · · · | | |
| Other: Comments: Observer(s): | | | | | Date: | · | |
| finch | | SALAZ | 9 <u>~</u> | | 8-1 | -03 | |

PATROL: RIGH AGESSIEN

DATE: 8-1-05

If cleanup by Debris Control is advisable contact: Channel Maintenance Office: (708) 588-4040 Greg LaFlame - (708) 220-7143 Brian Kalada - (708) 380-9804

| CSO | Lawrence Ave. Active | | Racine Ave. | Active | |
|-------|----------------------|----------|-------------|--------|---|
| | Inactive | . | Inactive | | • |
| S/B @ | Dan Ryan | Active | Debris: | | |
| South | Bank | Inactive | | | |

| TIME | LOCATION | DESCRIPTION (Type of Debris) Sanitary, Wind Blown, Dumped | EST. AMOUNT OF DEBRIS | Photo # | Contact |
|------|----------|--|--------------------------|------------|---------|
| | | Par la | | | • • |
| | | NME | | | |
| | | | | | |
| | | | | .* | |

Bridge and Bank Activity

| Location | Activity Observed |
|----------|--------------------------------|
| | NONE |
| | |
| Location | Illegal Fleeting, Barge ID #'s |

Signature:_

| Activity | North Shore Channel | North Branch | Main and S. Branch | CSSC above Junction | CSSC below Junction | Cal-Sag | Little Calumet River |
|--|---------------------------|-----------------|--------------------------|------------------------|------------------------|---------|----------------------------|
| Swimming, diving or jumping Skiing or Tubing Wading Canoeing, sculling, or kayaking | | | 2020 | | | · | |
| Other: | | | Ŀ | | | | |
| Comments: | | • | • | | | • | |
| Observer(s): | | | | | Date: 8-1 | -05 | |
| | ، ، ، <u>وسطانی</u> | SALAZA | 1R | | | | |

TRIP LOG

PATROL: Columet

DATE: 8.7 05

FLOATABLES

If cleanup by Debris Control is advisable contact: Channel Maintenance Office: (708) 588-4040 Greg LaFlame - (708) 220-7143 Brian Kalada - (708) 380-9804

| CSO | Lawrence Ave. Active | | Racine Ave. | Active | |
|-------|----------------------|----------|-------------|--------|--|
| | Inactive | • | Inactive | | |
| S/B @ | Dan Ryan | Active | Debris: | | |
| South | Bank | Inactive | | | |

| TIME | LOCATION | DESCRIPTION (Type of Debris) Sanitary, Wind Blown, Dumped | EST. AMOUNT OF DEBRIS | Photo # | Contact |
|------|----------|--|--------------------------|------------|---------|
| | | | | | |
| | | | | | |
| | | | | | |
| | | . / | | · | • |

Bridge and Bank Activity

| Location | Activity Observed | | | |
|----------|--------------------------------|--|--|--|
| | | | | |
| | | | | |
| Location | Filegal Fleeting, Barge ID #'s | | | |
| | | | | |

Signature:_

| Activity | North Shore Channel | North Branch | Main and S. Branch | CSSC above Junction | CSSC below Junction | Cal-Sag | Little Calumet River |
|---|---------------------------|-----------------|--------------------------|------------------------|------------------------|---------|----------------------------|
| Swimming, diving or jumping Skiing or Tubing | | | | | | | |
| Wading | | | | | | | |
| Canoeing, sculling, or kayaking | | | | | | | 1 |
| Fishing | | | | | | 2 | |
| Other: | | | | | | | L |
| Comments: | | | | | | | |
| | | | | | | • • | |
| Observer(s): | | | | | Date: | | |
| Blough | | | | | 6.2.0 | 5 | |

PATROL: North

DATE: V

FLOATABLES

If cleanup by Debris Control is advisable contact: Channel Maintenance Office: (708) 588-4040 Greg LaFlame - (708) 220-7143 Brian Kalada - (708) 380-9804

| CSO Lawrence Ave Inactive | e. Active | Racine Ave. Active Inactive_v/ |
|------------------------------|---------------------|-----------------------------------|
| S/B @ Dan Ryan South Bank | Active Inactive/ | Debris: |

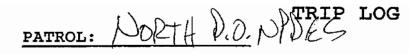
| TIME | LOCATION | DESCRIPTION (Type of Debris) Sanitary, Wind Blown, Dumped | EST. AMOUNT OF DEBRIS | Photo # | Contact |
|------------|----------|--|--------------------------|------------|---------|
| ALL DAY | | LIGHT WIND BLOWN | | | |
| | | | | | |
| | | | | | |
| | | | | | |

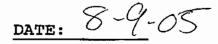
Bridge and Bank Activity

| Location | Activity Observed |
|----------|---------------------------------------|
| | 1/2 |
| | · · · · · · · · · · · · · · · · · · · |
| Location | Illegal Fleeting, Barge ID #'s |
| | |

Signature: N

| Activity | North Shore Channel | North Branch | Main and S. Branch | CSSC above Junction | CSSC below Junction | Cal-Sag | Little Calumet River |
|---|---------------------------|-----------------|--------------------------|------------------------|------------------------|---------|----------------------------|
| Swimming, diving or jumping Skiing or Tubing Wading | | | | | | | |
| Canoeing, sculling, or kayaking Fishing | 2-4- | 6 | | | | | |
| Other: Comments: | · . | | <u> </u> | | | Â. | |
| Observer(s): | | | | | Date: 8-4-0 | 5 | |





If cleanup by Debris Control is advisable contact: Channel Maintenance Office: (708) 588-4040 Greg LaFlame - (708) 220-7143 Brian Kalada - (708) 380-9804

| CSO | Lawrence Ave Inactive | e. Active | Racine Ave. Inactive X | Active |
|----------------|--------------------------|--------------------|---------------------------|--------|
| S/B @ South | Dan Ryan Bank | Active Inactive | Debris: | |

| TIME | LOCATION | DESCRIPTION (Type of Debris) Sanitary, Wind Blown, Dumped | EST. AMOUNT OF DEBRIS | Photo # | Contact |
|------|----------------|--|--------------------------|------------|---------|
| 085t | CICERO | SHEED + SCUM AT WRECK STE | | | |
| 0905 | COMED-KODYie | WMBER- WOOD WIND BLOWN | 1/2 mile " | NO | |
| 040 | Bubble Circell | WIND BLOWN | 100 × 160 | | |
| 1045 | KINZIE | VEGETATION & WINDBLOWD | 5M. | | |

Bridge and Bank Activity

| Location | Activity Observed | | | |
|----------|--------------------------------|--|--|--|
| | | | | |
| Togation | Tllegal Fleeting Barge TD #/g | | | |
| Location | Illegal Fleeting, Barge ID #'s | | | |

Signature:_

| Activity | North Shore Channel | North Branch | Main and S. Branch | CSSC above Junction | CSSC below Junction | Cal-Sag | Little Calumet River |
|---|---------------------------|-----------------|--------------------------|------------------------|---------------------------------------|---------|----------------------------|
| Swimming, diving or jumping Skiing or Tubing Wading Canoeing, sculling, of kayaking Hishing Other: Rec | | | | | · · · · · · · · · · · · · · · · · · · | | |
| Comments: Observer(s): | 291 | | | · | Date: 0B 09 | 05 | |

PATROL: Fish Shouk Bubble Creek

DATE: 08-10-05

FLOATABLES

If cleanup by Debris Control is advisable contact: Channel Maintenance Office: (708) 588-4040 Greg LaFlame - (708) 220-7143 Brian Kalada - (708) 380-9804

| CSO | Lawrence Ave. Active | | Racine Ave. Active |
|-------|----------------------|----------|--------------------|
| | Inactive | | Inactive_1/_ |
| S/B @ | Dan Ryan | Active | Debris: |
| South | Bank | Inactive | |

| TIME | LOCATION | DESCRIPTION (Type of Debris) Sanitary, Wind Blown, Dumped | EST. AMOUNT OF DEBRIS | Photo # | Contact |
|------|--------------|--|--------------------------|------------|---------|
| 1330 | COM ED | WOOD WIND BLOWN | Small | | |
| 1345 | KEDZIE | , ч и и | SMALL | | |
| 1415 | Bubble Greek | Profilectics - WIND BLOWN | SMALL | | |
| | | (involuglactics) | | | |

Bridge and Bank Activity

| Location | Activity Observed |
|----------|--------------------------------|
| | • |
| | |
| Location | Illegal Fleeting, Barge ID #'s |
| | |

Signature:___

| Activity | North Shore Channel | North Branch | Main and S. Branch | CSSC above Junction | CSSC below Junction | Cal-Sag | Little Calumet River |
|--|---------------------------|-----------------|--------------------------|------------------------|------------------------|---------|----------------------------|
| Swimming, diving or jumping Skiing or Tubing Wading Canoeing, sculling, or kayaking | | | | | | | |
| Other: Rec | | - | | 111 | | | |
| Observer(s): IC VILLANI Date: DB/10/05 | | | | | | | |

PATROL: PC1 - SOUTH DO - NPDES

DATE: 08-11/05

FLOATABLES

If cleanup by Debris Control is advisable contact: Channel Maintenance Office: (708) 588-4040 Greg LaFlame - (708) 220-7143 Brian Kalada - (708) 380-9804

| CSO | Lawrence Ave | Active | Racine Ave. | Active |
|-------|--------------|----------|-------------|--------|
| - | Inactive | | Inactive | |
| S/B @ | Dan Ryan | Active | Debris: | |
| South | Bank | Inactive | | |

| TIME | LOCATION | DESCRIPTION (Type of Debris) Sanitary, Wind Blown, Dumped | EST. AMOUNT OF DEBRIS | Photo # | Contact |
|------|----------|--|--------------------------|------------|---------|
| 0945 | GATA | LSSC. WIND Blown | Small | | |
| | | | | | |
| | | · | | | |
| • | | | | | |

Bridge and Bank Activity

| Location | Activity Observed | | | | |
|----------|---------------------------------------|--|--|--|--|
| · | • | | | | |
| Location | Illegal Fleeting, Barge ID #'s | | | | |
| 10000101 | · · · · · · · · · · · · · · · · · · · | | | | |

| Activity | North Shore Channel | North Branch | Main and S. Branch | CSSC above Junction | CSSC below Junction | Cal-Sag | Little Calumet River |
|---|---------------------------|-----------------|--------------------------|------------------------|------------------------|---------|----------------------------|
| Swimming, diving or jumping | | | | | | | |
| Skiing or Tubing Wading | | | | | | | |
| Canoeing, sculling, or kayaking | | | | | | | |
| Fishing | | | | | | | |
| Other: 72cc | | | | · | | | |
| Conuments. | | | | | | | |
| Observer(s): K. U. C. C. Ang OB-11-05 | | | | | | | |
| K. V. Clami 00-11-05 | | | | | | | |

PATROL: Servicos MBNINO

DATE: 08/17/05

FLOATABLES

If cleanup by Debris Control is advisable contact: Channel Maintenance Office: (708) 588-4040 Greg LaFlame - (708) 220-7143 Brian Kalada - (708) 380-9804

| CSO | Lawrence Ave Inactive | e. Active | Racine Ave. Active Inactive |
|-------|--------------------------|-----------|--------------------------------|
| S/B @ | Dan Ryan | Active | Debris: |
| South | Bank | Inactive | |

| TIME | LOCATION | DESCRIPTION (Type of Debris) Sanitary, Wind Blown, Dumped | EST. AMOUNT OF DEBRIS | Photo # | Contact |
|------|-------------|--|--------------------------|------------|---------|
| 1300 | Ango Dischy | WIND BLOWN | SUGHT. | | |
| | | | | | |
| | | | | | |
| | | · · · · · | | | |

Bridge and Bank Activity

| Location | Activity Observed | | | |
|----------|--------------------------------|--|--|--|
| | | | | |
| | | | | |
| Location | Illegal Fleeting, Barge ID #'s | | | |

Signature mu

| Activity | North Shore Channel | North Branch | Main and S. Branch | CSSC above Junction | CSSC below Junction | Cal-Sag | · Little Calumet River |
|---|---------------------------|-----------------|--------------------------|------------------------|------------------------|---------|------------------------------|
| Swimming, diving or jumping Skiing or Tubing Wading | | | | | | | |
| Canceing, sculling, or kayaking Rishing | | | / | | 11 | | |
| Other: <u>Pe</u> c_ | | | | - <u>-</u> | 11 | | |
| Observer(s): L. U.L.CAMI OB/12/05 | | | | | | | |

DATE: 08/15/05

FLOATABLES

TRIP LOG

If cleanup by Debris Control is advisable contact: Channel Maintenance Office: (708) 588-4040 Greg LaFlame - (708) 220-7143 Brian Kalada - (708) 380-9804

PATROL: SOUTH NPDES-83+ SEPHEN ST.

| CSO Lawrence Ave | e. Active | Racine Ave. Inactive | Active |
|------------------|-----------|-------------------------|--------|
| S/B @ Dan Ryan | Active | Debris: | |
| South Bank | Inactive | • | |

| TIME | LOCATION | DESCRIPTION (Type of Debris) Sanitary, Wind Blown, Dumped | EST. AMOUNT OF DEBRIS | Photo # | Contact |
|------|------------------------------|--|--------------------------|------------|---------|
| | ARGO (ONN) | WIND BLOWN | SMALL 50X50 | | |
| 0930 | MANHOM AD HO WILLOW SPOIN | SCATTEROD WIND Stow | - 1 mile long | | |
| 1000 | JUNCTION CAL R | | 14 mile . | | |
| | | | | | |

Bridge and Bank Activity

| Location | Activity Observed |
|----------|--------------------------------|
| | |
| | |
| Location | Illegal Fleeting, Barge ID #'s |
| | / |

Signature: ler-

| Activity | North Shore Channel | North Branch | Main and S. Branch | CSSC above Junction | CSSC below Junction | Cal-Sag | Little Calumet River |
|--|---------------------------|-----------------|--------------------------|------------------------|------------------------|----------|----------------------------|
| Swimming, diving or jumping Skiing or Tubing Wading Canoeing, sculling, or kayaking | | | | | | | |
| Other: Fishing Comments: | | | /// | | | | |
| Observer(s): K. V. UAM Date: 03/15/05 | | | | | | | |
| / | | | | I | / | <u> </u> | |

PATROL: SOUTH DO NADES

DATE: 08/16/05

FLOATABLES

If cleanup by Debris Control is advisable contact: Channel Maintenance Office: (708) 588-4040 Greg LaFlame - (708) 220-7143 Brian Kalada - (708) 380-9804

| CSO | Lawrence Ave | Active | Racine Ave. | Active |
|-------|--------------|----------|-------------|--------|
| | Inactive | - | Inactive | |
| S/B @ | Dan Ryan | Active | Debris: | |
| South | Bank | Inactive | | |

| TIME | LOCATION | DESCRIPTION (Type of Debris) Sanitary, Wind Blown, Dumped | EST. AMOUNT OF DEBRIS | Photo # | Contact |
|------|-------------|--|--------------------------|------------|---------|
| 1000 | UNCTION CAR | WIND BLOWN | 100×40 | NO | |
| | | | | | |
| | | | | | |
| | N | | | | |

Bridge and Bank Activity

| Location | Activity Observed | | |
|----------|--------------------------------|--|--|
| | | | |
| Location | Illegal Fleeting, Barge ID #'s | | |
| | | | |

Signature: al

| Activity | North Shore Channel | North Branch | Main and S. Branch | CSSC above Junction | CSSC below Junction | Cal-Sag | Little Calumet River |
|---|---------------------------|-----------------|--------------------------|------------------------|------------------------|---------|----------------------------|
| Swimming, diving or jumping Skiing or Tubing | | | | | | | |
| Wading Canoeing, sculling, or kayaking Other: | | | | | | // | |
| Other: Kec | | | | 11 | [| [[[]] | 1441 |
| | | | | | | | |
| Observer(s): K. VICLAM | , | | | | Date: 08/16 | 105 | |
| | | | | , | | ······ | |

PATROL: SOUTH DO

DATE: 5-17-03

FLOATABLES

If cleanup by Debris Control is advisable contact: Channel Maintenance Office: (708) 588-4040 Greg LaFlame - (708) 220-7143 Brian Kalada - (708) 380-9804

| CSO | Lawrence Ave | Active | Racine Ave. Active |
|-------|--------------|----------|--------------------|
| | Inactive | | Inactive |
| S/B @ | Dan Ryan | Active | Debris: |
| South | Bank | Inactive | |

| TIME | LOCATION | DESCRIPTION (Type of Debris) Sanitary, Wind Blown, Dumped | EST. AMOUNT OF DEBRIS | Photo # | Contạct |
|------|----------|--|--------------------------|------------|---------|
| 0900 | RLASKI | WINDBLOWN | 4075 | | |
| | | | | | |
| | | · · · · · · · · · · · · · · · · · · · | | | |

Bridge and Bank Activity

| Location | Activity Observed | | | | |
|----------|--------------------------------|-------------|--|--|--|
| | • | · · · · · · | | | |
| | | | | | |
| Location | Illegal Fleeting, Barge ID #'s | | | | |
| | | , | | | |

Signature:_

| Activity | North Shore Channel | Main —and S.— Branch | -CSSC above Junction | CSSC below Junction | Cal-Sag | Little Calumet Ræcr |
|---|---------------------------|--------------------------------|-------------------------|------------------------|---------|---------------------------|
| Swimming, diving or jumping Skiing or Tubing | | - | | | | |
| Wading | | | | | | |
| Canoeing, sculling, or kayaking Fishing | | | | | | |
| Other: | | | | | | |
| Comments: | | | | | | |
| NONE | | · · · · · | | | | |
| Observer(s): | | | | $\frac{1}{5} - 17 - 0$ | \ ن | |

TRIP LOG

PATROL: CSSC assessment study

DATE: 8/17/05

FLOATABLES

If cleanup by Debris Control is advisable contact: Channel Maintenance Office: (708) 588-4040 Greg LaFlame - (708) 220-7143 Brian Kalada - (708) 380-9804

| CSO | Lawrence Ave. Active Inactive | | Racine Ave. Active Inactive |
|-------|----------------------------------|----------|--------------------------------|
| S/B @ | Dan Ryan | Active | Debris: |
| South | Bank | Inactive | |

| TIME | LOCATION | DESCRIPTION (Type of Debris) Sanitary, Wind Blown, Dumped | EST. AMOUNT OF DEBRIS | Photo # | Contact |
|--------------|----------|--|--------------------------|------------|---------|
| <i>1</i> 850 | Cicena | WIND Blaun | SCATTOROS | | |
| | | | | | |
| | | | | | |
| | | | | | |

Bridge and Bank Activity

| Location | Activity Observed |
|----------|--------------------------------|
| | · · · · |
| | |
| Location | Illegal Fleeting, Barge ID #'s |
| | · · / |

Signature:

| Activity | North Shore Channel | North Branch | Main and S. Branch | CSSC above Junction | CSSC below Junction | Cal-Sag | Little Calumet River |
|---|---------------------------|-----------------|--------------------------|------------------------|------------------------|---------|----------------------------|
| Swimming, diving or jumping Skiing or Tubing Wading Canoeing, sculling, or kayaking Fishing | | | | | | | |
| Other: Rec Comments: | | | 11 | | | | |
| Observer(s): Date: | | | | | | | |

PATROL: LARAMIE TO MAPINE SHOV.

DATE: 8-18-05

FLOATABLES

If cleanup by Debris Control is advisable contact: Channel Maintenance Office: (708) 588-4040 Greg LaFlame - (708) 220-7143 Brian Kalada - (708) 380-9804

.

| CSO Lawrence Ave | e. Active | Racine Ave. | Active |
|------------------|-----------|-------------|--------|
| Inactive | - | Inactive | |
| S/B @ Dan Ryan | Active | Debris: | |
| South Bank | Inactive | | |

| TIME | LOCATION | DESCRIPTION (Type of Debris) Sanitary, Wind Blown, Dumped | EST. AMOUNT OF DEBRIS | Photo # | Contact |
|------|--------------|--|--------------------------|------------|---------|
| 0910 | CORN PRODUCT | VEGETATION, PLASTIC + SANITARY | SM. | | |
| 1000 | SPCT SAG | NOOD DEBAIS | SM. | | |
| | | | | | |
| | | · | | | |

Bridge and Bank Activity

| Location | Activity Observed | | |
|----------|--------------------------------|--|--|
| | | | |
| | | | |
| Location | Illegal Fleeting, Barge ID #'s | | |

Signature:

| Swimming, diving or jumping | Junction | Cal-Sag | Risver |
|---------------------------------|-----------|--------------|--------|
| Skiing or Tubing Wading | | · | |
| Canoeing, sculling, or kayaking | | 11 | |
| Other: Comments: | | <u>-1104</u> | |
| Observer(s): CONCO | Date: | | |

NORTHDO PATROL:

DATE: 08/18/05

FLOATABLES

If cleanup by Debris Control is advisable contact: Channel Maintenance Office: (708) 588-4040 Greg LaFlame - (708) 220-7143 Brian Kalada - (708) 380-9804

| CSO | Lawrence Ave | Active | Racine Ave. | Active |
|-------|--------------|------------|-------------|--------|
| | Inactive_/ | - | Inactive V | |
| S/B @ | Dan Ryan | Active | Debris: | |
| South | Bank | Inactive_V | | |

| TIME | LOCATION | DESCRIPTION (Type of Debris) Sanitary, Wind Blown, Dumped | EST. AMOUNT OF DEBRIS | Photo # | Contact |
|------|--------------|--|--------------------------|------------|---------|
| 0910 | (OMED(EAST) | WIND BLOWN WOOD BOTTLES | 205 ×15- | NO | |
| 1045 | NORTH Branch | Branches WIND Blan | From Fulleron ye | , | |
| HZO. | KINZIE ST. | WIND BLOWN | JONGAY SOKSO | | |
| | | | | | |

Bridge and Bank Activity

| Location | Activity Observed |
|----------|--------------------------------|
| | |
| | |
| Location | Illegal Fleeting, Barge ID #'s |
| | |

ull an Signature:_ 110

| Activity | North Shore Channel | North Branch | Main and S. Branch | CSSC above Junction | CSSC below Junction | Cal-Sag | Little Calumet River |
|---|---------------------------|-----------------|--------------------------|------------------------|------------------------|---------|----------------------------|
| Swimming, diving or jumping Skiing or Tubing | | | | | | | |
| Wading | | | | | | | |
| Canoeing sculling, of kayaking | 114 | 11-11 | | | | | |
| Other: | | | | | | | |
| Comments: | | | | | | | |
| | | | | | | | |
| Observer(s): K. VILLA | Ri | | | | Date: | | |
| K. VICLA | | | | | | | |

DATE: 8-19-05

PATROL: EPA CAUSAD SAMPLES CALUMET WER -> STICKNEY

FLOATABLES

If cleanup by Debris Control is advisable contact: Channel Maintenance Office: (708) 588-4040 Greg LaFlame - (708) 220-7143 Brian Kalada - (708) 380-9804

÷

| CSO | Lawrence Ave | Active | Racine Ave. | Active |
|-------|--------------|----------|-------------|--------|
| | Inactive | - | Inactive | |
| S/B @ | Dan Ryan | Active | Debris: | |
| South | Bank | Inactive | | |

| TIME | LOCATION | DESCRIPTION (Type of Debris) Sanitary, Wind Blown, Dumped | EST. AMOUNT OF DEBRIS | Photo # | Contact |
|------|-----------|--|--------------------------|------------|---------|
| 1100 | JUPCT SPG | WOOD-PAPER- | SM, | | |
| | | | | | |
| | | · | | | • |
| | | | | | |

Bridge and Bank Activity

| Location | Activity Observed |
|----------|--------------------------------|
| | |
| Location | Illegal Fleeting, Barge ID #'s |

Signature:_

| Activity | North Shore Channel | North Branch | Main and S. Branch | -CSSC above | CSSC below Junction | Cal-Sag | Little Calumet River |
|---|---------------------------|-----------------|--------------------------|-------------|------------------------|---------|----------------------------|
| Swimming, diving or jumping Skiing or Tubing Wading Canoeing, sculling, or kayaking Fishing Other: | | | | | | | |
| Comments: Observer(s): CONDOM | | · · - · | | | Date: | | |

PATROL: 10 FISH SHOCKING CICERD

<u> DATE: *B - 22-05*</u>

FLOATABLES

If cleanup by Debris Control is advisable contact: Channel Maintenance Office: (708) 588-4040 Greg LaFlame - (708) 220-7143 Brian Kalada - (708) 380-9804

| CSO | Lawrence Ave | Active | Racine Ave. | Active |
|-------|--------------|----------|-------------|--------|
| | Inactive | _ | Inactive | |
| S/B @ | Dan Ryan | Active | Debris: | |
| South | Bank | Inactive | | |

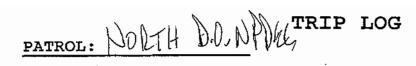
| TIME | LOCATION | DESCRIPTION (Type of Debris) Sanitary, Wind Blown, Dumped | EST. AMOUNT OF DEBRIS | Photo # | Contact |
|------|----------|--|--------------------------|------------|---------|
| | | | | | |
| | | NORE | | | |
| | | | | • | |
| | | | | | |

Bridge and Bank Activity

| Location | Activity Observed | | | | |
|----------|--------------------------------|--|--|--|--|
| | NURE | | | | |
| | | | | | |
| Location | Illegal Fleeting, Barge ID #'s | | | | |
| | · · | | | | |

Signature:_

| Activity | North Shore Channel | North Branch | Main and S. Branch | CSSC above Junction | CSSC below Junction | Cal-Sag | Little Calumet River |
|---|---------------------------|-----------------|--|------------------------|------------------------|---------|----------------------------|
| Swimming, diving or jumping Skiing or Tubing Wading Canoeing, sculling, or kayaking Fishing | | | · | | | | |
| Other: | | | | | | | |
| Comments: Observer(s): B = 22.0.5 | | | | | | | |
| SALAZAR | | | | | | | |



DATE: 8-23-05

FLOATABLES

If cleanup by Debris Control is advisable contact: Channel Maintenance Office: (708) 588-4040 Greg LaFlame - (708) 220-7143 Brian Kalada - (708) 380-9804

| CSO | Lawrence Ave Inactive | •. Active | Racine Ave. Active |
|-------|--------------------------|--------------|--------------------|
| S/B @ | Dan Ryan | Active | Debris: |
| South | Bank | Inactive X | |

| TIME | LOCATION | DESCRIPTION (Type of Debris) Sanitary, Wind Blown, Dumped | EST. AMOUNT OF DEBRIS | Photo # | Contact |
|-------|----------|--|--------------------------|------------|---------|
| 0855 | PULASKI | WOOD & GAABAGE | MED. | | |
| 09-30 | HAUSTED | WINDDLOWP GARBAGE TARY PLASTI | C SMALL | | |
| | | | - | | |
| | | | | | |

Bridge and Bank Activity

| Location | Illegal Fleeting, Barge ID #'s |
|----------|--------------------------------|

Signature:

| Activity | North Shore Channel | North Branch | Main and S. Branch | CSSC above Junction | CSSC below Junction | Cal-Sag | Little Calumet River | |
|--|---------------------------|-----------------|--------------------------|------------------------|------------------------|---------|----------------------------|--|
| Swimming, diving or jumping | • | | | | | | | |
| Skiing or Tubing | | | | | | | | |
| Wading | | | | | | | | |
| Canoeing, sculling, or kayaking Fishing | | NUT | | | | | | |
| Other: REC BURTS | | | | | | | | |
| Comments: | | | | | | _ | | |
| Observer(s): Date: | | | | | | | | |

PATROL: SOUTH DO

DATE: 8/23/05

FLOATABLES

If cleanup by Debris Control is advisable contact: Channel Maintenance Office: (708) 588-4040 Greg LaFlame - (708) 220-7143 Brian Kalada - (708) 380-9804

| CSO | Lawrence Ave | e. Active | Racine Ave. | Active |
|-------|--------------|-----------|-------------|--------|
| | Inactive | - | Inactive | |
| S/B @ | Dan Ryan | Active | Debris: | |
| South | Bank | Inactive | | |

| TIME | LOCATION | | | Type of Debris) Blown, Dumped | EST. AMOUNT OF DEBRIS | Photo # | Contact |
|------|----------|-----|-------|----------------------------------|--------------------------|------------|---------|
| 0900 | BIORA. | WND | BLOWN | STICLE Branches | SMALL SCATTORE | o NO | |
| | | | | | | | |
| | | | • | | | | |
| | | | , | • | | · | |

Bridge and Bank Activity

| Location | Activity Observed | |
|----------|--------------------------------|--|
| | | |
| Location | Illegal Fleeting, Barge ID #'s | |
| | | |

Signature: Ser Mallen

| Activity | North Shore Channel | North Branch | Main and S. Branch | -CSSC above | CSSC below Junction | Cal-Sag | Little Calumet R is /er | |
|--|---------------------------|-----------------|--------------------------|-------------|------------------------|---------|--------------------------------------|--|
| Swimming, diving or jumping Skiing or Tubing | | | | | | | | |
| Wading Canoeing, sculling, or kayaking Fishing | | | | | · . | 1/ | | |
| Other: Rec | | | | , | 11. | 444 | 111 | |
| Comments: | | | | | | | | |
| Observer(s): L. U. U. Ani Date: 08/23/05 | | | | | | | | |

PATROL: CAL D.O.

DATE: 8-24-05

FLOATABLES

If cleanup by Debris Control is advisable contact: Channel Maintenance Office: (708) 588-4040 Greg LaFlame - (708) 220-7143 Brian Kalada - (708) 380-9804

| CSO | Lawrence Ave. Active | | Racine Ave. | Active |
|-------|----------------------|----------|-------------|--------|
| | Inactive | - | Inactive | |
| S/B @ | Dan Ryan | Active | Debris: | |
| South | Bank | Inactive | | |

| TIME | LOCATION | DESCRIPTION (Type of Debris) Sanitary, Wind Blown, Dumped | EST. AMOUNT OF DEBRIS | Photo # | Contạct |
|------|-----------|--|--------------------------|------------|---------|
| 0930 | HARLEM TO | | ory + wood | SM. | |
| | CORP | PRADUCTS | | | |
| | | | | | |
| | | • | | | |

Bridge and Bank Activity

| Location | Activity Observed | |
|----------|--------------------------------|--|
| | | |
| | | |
| Location | Illegal Fleeting, Barge ID #'s | |
| | | |

Signature:

| | Activity | North Shore Channel | North Branch | Main and S. Branch | -CSSC-above | CSSC below Junction | Cal-Sag | Little Calumet River |
|---|---|---------------------------|-----------------|--------------------------|-------------|------------------------|---------|----------------------------|
| | Swimming, diving or jumping Skiing or Tubing | | | | | | | |
| | Wading | | | | | | | |
| | Canoeing, sculling, or kayaking Fishing | | | | | | THINK | THAT |
| | Other: | | | | | | | |
| Ĭ | Comments: | | | | | | | |
| | | | | | | | | |
| | Observer(s): CONROY | | | | | Date: | | |

PATROL: NORTH RISK ASSESMANDENT

DATE: 8/24/05

FLOATABLES

If cleanup by Debris Control is advisable contact: Channel Maintenance Office: (708) 588-4040 Greg LaFlame - (708) 220-7143 Brian Kalada - (708) 380-9804

| CSO | Lawrence Aye. Active | | Racine Ave. Active Inactive |
|-------|----------------------|----------|--------------------------------|
| S/B @ | Dan Ryan | Active | Debris: |
| South | Bank | Inactive | |

| TIME | LOCATION | DESCRIPTION (Type of Debris) Sanitary, Wind Blown, Dumped | EST. AMOUNT OF DEBRIS | Photo # | Contact |
|------|----------------|--|--------------------------|------------|---------|
| 0845 | COMED assc | FLOATING WIND BLOON | Hanklorg Dei | DE NO | |
| 1100 | NOVETH Brande. | ATTACHOD TO UP STROAM BOSH | 5.40 × 10 | AD | |
| | | , | | | |
| | | | | | |

Bridge and Bank Activity

| Location | Activity Observed |
|----------|--------------------------------|
| | · |
| Location | Illegal Fleeting, Barge ID #'s |
| hocación | |

| Activity | North Shore Channel. | North Branch | Main and S. Branch | CSSC above Junction | CSSC below Junction | Cal-Sag | Little Calumet River |
|---|----------------------------|-----------------|--------------------------|------------------------|------------------------|---------|----------------------------|
| Swimming, diving or jumping Skiing or Tubing Wading Canoeing Culling, or kayaking Fishing | il | | | | | | |
| Other: REL Comments: Observer(s): //. U/LLAM | | | | | Date: 08/24/ | 165 | |
| | | | | | | | |

DATE: 8-25-05

SOUTH D. D. CROSS S DC. NPIOES STUDY

PATROL: 100

FLOATABLES

If cleanup by Debris Control is advisable contact: Channel Maintenance Office: (708) 588-4040 Greg LaFlame - (708) 220-7143 Brian Kalada - (708) 380-9804

| CSO | Lawrence Ave. Active | | Racine Ave. Active | ٦ |
|-------|----------------------|----------|--------------------|---|
| | Inactive_ | | Inactive V | · |
| S/B @ | Dan Ryan | Active | Debris: | |
| South | Bank | Inactive | | |

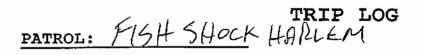
| TIME | LOCATION | DESCRIPTION (Type of Debris) Sanitary, Wind Blown, Dumped | EST. AMOUNT OF DEBRIS | Photo # | Contact |
|------|----------|--|--------------------------|------------|---------|
| | | | | | |
| | | NONE | | | |
| | | | | | • |
| | | | | | |

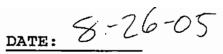
Bridge and Bank Activity

| Location | Activity Observed |
|----------|--------------------------------|
| | |
| | |
| Location | Illegal Fleeting, Barge ID #'s |
| | |

Signature:_

| Activity | North Shore Channel | North Branch | Main and S. Branch | -CSSC-above | CSSC below | Cal-Sag | Little Calumet Røver |
|---|---------------------------|-----------------|--------------------------|-------------|------------|---------------------------------------|----------------------------|
| Swimming, diving or jumping Skiing or Tubing Wading | | | | | | | |
| Canoeing, sculling, or kayaking Fishing | | | | | | · · · · · · · · · · · · · · · · · · · | |
| Other: Comments: | | | | | J | | |
| Observer(s): | | | | | Date: | 25-0 | <u>95</u> |
| 7 | | SALA | ZAZ | | | | , |





FLOATABLES

If cleanup by Debris Control is advisable contact: Channel Maintenance Office: (708) 588-4040 Greg LaFlame - (708) 220-7143 Brian Kalada - (708) 380-9804

| CSO | Lawrence Ave. Active | | Racine Ave. | Active |
|-------|----------------------|----------|-------------|--------|
| | Inactive | - | Inactive | |
| S/B @ | Dan Ryan | Active | Debris: | |
| South | Bank | Inactive | | |

| TIME | LOCATION | DESCRIPTION (Type of Debris) Sanitary, Wind Blown, Dumped | EST. AMOUNT OF DEBRIS | Photo # | Contact |
|------|----------|--|--------------------------|------------|---------|
| | | PONE | | | |
| | | | | | |
| | | · | | | |
| | | · · · · · · · · · · · · · · · · · · · | | | |

Bridge and Bank Activity

| Location | Activity Observed | | |
|----------|--------------------------------|--|--|
| | • | | |
| Location | Illegal Fleeting, Barge ID #'s | | |
| | · · · | | |

Signature:_

Recreational Survey of Chicago Area Waterway System. (Enter approximate number seen.)

| Activity | North Shore Channel | North Branch | Main and S. Branch | CSSC above Junction | CSSC below Junction | Cal-Sag | Little Calumet River |
|---|---------------------------|-----------------|--------------------------|------------------------|------------------------|---------|----------------------------|
| Swimming, diving or jumping Skiing or Tubing | | | | | | | |
| Wading Canoeing, sculling, or kayaking | | | | | | | |
| Other: $R \in C B i A T$ | | | | <u>_</u> [/ | | · | |
| Comments: | | | | <u> </u> | | | |
| | | | | | Datas | | |
| Observer(s): LCONRO | 4 | | | | Date: | | |
| | | | | | | | |

.

PATROL: South (AL RIVER Park Assessment

DATE: 08/30/05

FLOATABLES

If cleanup by Debris Control is advisable contact: Channel Maintenance Office: (708) 588-4040 Greg LaFlame - (708) 220-7143 Brian Kalada - (708) 380-9804

| | Lawrence Ave | Active | | Active |
|-------|--------------|----------|----------|--------|
| | Inactive | - | Inactive | |
| S/B @ | Dan Ryan | Active | Debris: | |
| South | Bank | Inactive | | |

| TIME | LOCATION | DESCRIPTION (Type of Debris) Sanitary, Wind Blown, Dumped | EST. AMOUNT OF DEBRIS | Photo # | Contact |
|------|-----------------------|--|--------------------------|------------|---------|
| 0840 | ANGO COUN STANCH | WIND BLOWN SCATTONED | SLIGHT | NO | |
| | CAL SAG 104 Bridge | WIND BLOWN | Slight . | | |
| | 104 Bridge | | | | • |
| | | • | | | |

Bridge and Bank Activity

| Location | Activity Observed |
|----------|-------------------|
| | |
| | |
| | |

Signature: Rau Mullar

| - | Activity | North Shore Channel | North Branch | Main and S. Branch | -CSSC-above Junction | CSSC below Junction | Cal-Sag | Little Calumet River |
|---|--|---------------------------|-----------------|--------------------------|-------------------------|------------------------|---------|----------------------------|
| ľ | Swimming, diving or jumping Skiing or Tubing Wading | | | | | | | |
| | Canoeing, sculling, or kayaking | · | | | | | 111 | |
| | Other: DEE c. Comments: Image: Comment com | | | | | | | /// |
| | Observer(s): K. Villan | · · · · · · | | | | Date: 08/30/ | 105 | |

PATROL: NORTH D.O. TRIP LOG

DATE: 8-30-05

FLOATABLES

If cleanup by Debris Control is advisable contact: Channel Maintenance Office: (708) 588-4040 Greg LaFlame - (708) 220-7143 Brian Kalada - (708) 380-9804

| CSO | Lawrence Aye | Active | Racine Ave. | Active | |
|-------|--------------|--------------|-------------|--------|--|
| | Inactive X | - | Inactive X | | |
| S/B @ | Dan Ryan (| Active | Debris: | | |
| South | Bank | Inactive X | | | |

| TIME | LOCATION | DESCRIPTION (Type of Debris) Sanitary, Wind Blown, Dumped | EST. AMOUNT OF DEERIS | Photo # | Contact |
|------|----------|--|--------------------------|------------|---------|
| 0850 | PULASKI | WOOD PAPER PLASTIC/STOPM | MED | | |
| | | | | | |
| | | | | | |
| | | | | | |

Bridge and Bank Activity

| Location | Activity Observed | |
|----------|--------------------------------|---|
| | | - |
| | | |
| Location | Illegal Fleeting, Barge ID #'s | |
| | · . | |

Signature:_

| Activity | North Shore Channel | North Branch | Main and S. Branch | CSSC above Junction | CSSC below Junction | Cal-Sag | Little Calumet River |
|--|---------------------------|---------------------------------------|--------------------------|------------------------|------------------------|---------|----------------------------|
| Swimming, diving or jumping Skiing or Tubing Wading Canoeing, sculling, or kayaking | · · | · · · · · · · · · · · · · · · · · · · | | | | | |
| Other: K4C 120A | | | · // | | | | |
| Observer(s): | 201 | | | | Date: 8 | /30/0 | 5 |

PATROL: South DO

DATE: 08/31/05

FLOATABLES

If cleanup by Debris Control is advisable contact: Channel Maintenance Office: (708) 588-4040 Greg LaFlame - (708) 220-7143 Brian Kalada - (708) 380-9804

| CSO Lawrence Av | e. Active | Racine Ave. Active |
|-----------------|-----------|--------------------|
| Inactive | | Inactive |
| S/B @ Dan Ryan | Active | Debris: |
| South Bank | Inactive | |

| TIME | LOCATION | DESCRIPTION (Type of Debris) Sanitary, Wind Blown, Dumped | EST. AMOUNT OF DEBRIS | Photo # | Contact |
|------|----------|--|--------------------------|------------|---------|
| | NO NOTIC | Ble FLORITABLES | | | |
| | | · · · · · · · · · · · · · · · · · · · | | | |
| | · · · | | | | |

Bridge and Bank Activity

| Location | Activity Observed | | |
|----------|--------------------------------|---|--|
| | | | |
| | · · · | | |
| Location | Illegal Fleeting, Barge ID #'s | • | |
| | | • | |

Signature: 12/2-

| Activity | North Shore Channel | Main and S. Branch | -CSSC above Junction | CSSC below Junction | Cal-Sag | Little Calumet R iv er |
|---|---------------------------|------------------------------|-------------------------|------------------------|---------|-------------------------------------|
| Swimming, diving or jumping Skiing or Tubing | | | | | | |
| Wading | | | | | | |
| Canoeing, sculling, or kayaking | | | | 111 | | ······ |
| Other: 72.22 | | C.f | | ++++-11 | | |
| Comments: | | | | | | |
| Observer(s): KUILA | m | | | Date: 08/3/ | 1/05 | |

DATE: 8-31-05

PATROL: PCI RISK STURY CICORON HARLOWING

FLOATABLES

If cleanup by Debris Control is advisable contact: Channel Maintenance Office: (708) 588-4040 Greg LaFlame - (708) 220-7143 Brian Kalada - (708) 380-9804

| CSO | Lawrence Ave Inactive | Active | Racine Ave. Inactive | Active |
|-------|--------------------------|----------|-------------------------|--------|
| S/B @ | Dan Ryan | Active | Debris: | |
| South | Bank | Inactive | | |

| TIME | LOCATION | DESCRIPTION (Type of Debris) Sanitary, Wind Blown, Dumped | EST. AMOUNT OF DEBRIS | Photo # | Contact |
|------|----------|--|--------------------------|------------|---------|
| | | NDAG | | | |
| | | | | | |
| | | | | | |

Bridge and Bank Activity

| Location | Activity Observed |
|----------|--------------------------------|
| | |
| | |
| Location | Illegal Fleeting, Barge ID #'s |
| | |

Signature:_

| Activity | North Shore Channel | North Branch | Main and S. Branch | CSSC above Junction | CSSC below Junction | Cal-Sag | Little Calumet River |
|---------------------------------|---------------------------|-----------------|--------------------------|------------------------|------------------------|---------|----------------------------|
| Swimming, diving or jumping | | | | | | | |
| Skiing or Tubing Wading | | | | | | | |
| Canoeing, sculling, or kayaking | | | | | | | |
| Fishing | | | | | | | |
| Other: | | | | | | | |
| Comments: | | | | | | | |
| Observer(s): | | | | | Date: | | |
| 7 | SALAZI | 22 | | | | | |

PATROL: South DO

DATE: 09/01/05

FLOATABLES

If cleanup by Debris Control is advisable contact: Channel Maintenance Office: (708) 588-4040 Greg LaFlame - (708) 220-7143 Brian Kalada - (708) 380-9804

| CSO | Lawrence Ave. Active | | Racine Ave. | Active |
|-------|----------------------|----------|-------------|--------|
| ĺ | Inactive | . | Inactive | |
| S/B @ | Dan Ryan | Active | Debris: | |
| South | Bank | Inactive | | |

| TIME | LOCATION | DESCRIPTION (Type of Debris) Sanitary, Wind Blown, Dumped | EST. AMOUNT OF DEBRIS | # | Contact |
|------|--------------|--|--------------------------|----------|---------|
| 0845 | Com ED | WIND BLOWN | 100 × 100- | NO | |
| 0930 | Bubbly Credi | WIND BLOWN | SCHTTONED | | |
| 1140 | JUNCTION CAL | WIND BLOWN VARIOUS | Brile X Bru | <u>.</u> | |
| | | | | | |

Bridge and Bank Activity

| Location | Activity Observed |
|----------|--------------------------------|
| | |
| Location | Illegal Fleeting, Barge ID #'s |
| HOCALION | |

Signature: Printfullar

| Activity | North Shore Channel | North Branch | Main —and S.— Branch | -CSSC-above Junction | CSSC below Junction | Cal-Sag | Little Calumet Ræcr |
|---|---------------------------|-----------------|----------------------------|-------------------------|------------------------|---------|---------------------------|
| Swimming, diving or jumping Skiing or Tubing Wading Canoeing, sculling, or kayaking Fishing | | | | | | | |
| Other: New Comments: | | • | | #H] | | | |
| Observer(s): <i>KU;U4</i> | bu' | | | | Date: 09/0, | 1/05 | |

PATROL: North

DATE: PCIT

FLOATABLES

If cleanup by Debris Control is advisable contact: Channel Maintenance Office: (708) 588-4040 Greg LaFlame - (708) 220-7143 Brian Kalada - (708) 380-9804

| CSO | Lawrence Ave | Active | Racine Ave. Active |
|-------|--------------|----------|--------------------|
| | Inactive 🕢 | | Inactive / |
| S/B @ | Dan Ryan | Active | Debris: |
| South | Bank | Inactive | |


| LOCATION | DESCRIPTION (Type of Debris) Sanitary, Wind Blown, Dumped | EST. AMOUNT OF DEBRIS | Photo # | Contact |
|----------|--|------------------------------|--|--|
| PoLaski | WIND BLOWN | 6075 | | |
| | · · · · · · · · · · · · · · · · · · · | | | |
| | | | | |
| | | Sanitary, Wind Blown, Dumped | Sanitary, Wind Blown, Dumped OF DEBRIS | Sanitary, Wind Blown, Dumped OF DEBRIS # |

Bridge and Bank Activity

| llegal Fl | leeting, B | Barge ID | #'s |
|-----------|------------|--------------------|----------------------------|
| | llegal F | llegal Fleeting, H | Illegal Fleeting, Barge ID |

_ Signature:_

| Activity | North Shor e Channel | North Branch | Main and S. Branch | CSSC above Junction | CSSC below Junction | Cal-Sag | Little Calumet River |
|---|---------------------------------------|-----------------|--------------------------|------------------------|------------------------|---------|----------------------------|
| Swimming, diving or jumping Skiing or Tubing | | | | | | | |
| Wading | | | | | | | |
| Canoeing, sculling, or kayaking | Ъ | | | | | | |
| Fishing | | | | | | | |
| Other: | | | | <u>`</u> | | | |
| Comments: | | • | | | | | |
| | | | | | | | |
| Observer(s): | | | | | Date: | | |
| Defenset | | | • | | 9-1-0 | 15 | |



DATE: 4-6-05

FLOATABLES

If cleanup by Debris Control is advisable contact: Channel Maintenance Office: (708) 588-4040 Greg LaFlame - (708) 220-7143 Brian Kalada - (708) 380-9804

.

| CSO | Lawrence Ave | Active | Racine Ave, Active | |
|-------|--------------|------------|--------------------|--|
| | Inactive | - | Inactive X | |
| S/B @ | Dan Ryan | Active | Debris: | |
| South | Bank | Inactive X | | |

| TIME | LOCATION | DESCRIPTION (Type of Debris) Sanitary, Wind Blown, Dumped | EST. AMOUNT OF DEBRIS | Photo # | Contact |
|------|----------|--|--------------------------|------------|---------|
| 0845 | PULASKI | WOOD + PLASTIC | SM. | | |
| | | · | | | |
| | | | | | · |
| | | | | | |

Bridge and Bank Activity

| Location | Activity Observed |
|----------|---------------------------------------|
| | · · · · · · · · · · · · · · · · · · · |
| Location | Illegal Fleeting, Barge ID #'s |

Signature:_

| Activity | North Shore Channel | | Main — and S: Branch | -CSSC-above | CSSC below Junction | Cal-Sag | Little Calumet R is /er |
|---------------------------------|---------------------------|------|---------------------------------------|-------------|------------------------|---------|--------------------------------------|
| Swimming, diving or jumping | | | | | | | |
| Skiing or Tubing Wading | | | | | | | |
| Canceing, sculling, or kayaking | | | | | | | |
| Other: PECBOAT | - | | 111 | | | | |
| Comments: | | | | | | | |
| Observer(s): LONDOL | 1 | | · · · · · · · · · · · · · · · · · · · | | Date: | | |

PATROL: North DO HUPDES

DATE: 09/06/05

FLOATABLES

If cleanup by Debris Control is advisable contact: Channel Maintenance Office: (708) 588-4040 Greg LaFlame - (708) 220-7143 Brian Kalada - (708) 380-9804

| CSO | | | Racine Ave. | Active |
|-------|-------------|------------|-------------|--------|
| | Inactive $$ | - | Inactive V | |
| S/B @ | Dan Ryan | Active | Debris: | |
| South | Bank | Inactive_V | | |

| TIME | LOCATION | DESCRIPTION (Type of Debris) Sanitary, Wind Blown, Dumped | EST. AMOUNT OF DEBRIS | Photo # | Contact |
|------|----------|--|--------------------------|------------|---------|
| 0350 | Com eD | SCATTENED /4mile | SATTOUD | | |
| L | | WIND Blown | | | |
| | | | | | |
| | | · | | | |

Bridge and Bank Activity

| Location | Activity Observed |
|----------|--------------------------------|
| | • |
| | |
| Location | Illegal Fleeting, Barge ID #'s |
| | |

..... 10 Signature: la. Kilano

| Activity | North Shore Channel | North Branch | Main and S. Branch | CSSC above Junction | CSSC below Junction | Cal-Sag | Little Calumet River |
|--|---------------------------|-----------------|--------------------------|------------------------|------------------------|---------|----------------------------|
| Swimming, diving or jumping Skiing or Tubing Wading Canoeing sculling, or kayaking Fishing | · · · · · | | | | | | |
| Other: Rec 111 Comments: Observer(s): Date: 09/06/05 | | | | | | | |
| 12. U.W.a | | | | | | /** | |

PATROL: South To HNPDES

DATE: 09/07/05

FLOATABLES

If cleanup by Debris Control is advisable contact: Channel Maintenance Office: (708) 588-4040 Greg LaFlame - (708) 220-7143 Brian Kalada - (708) 380-9804

÷

| CSO Lawrence Ave | Lawrence Ave. Active | | Active |
|------------------|----------------------|------------|--------|
| Inactive | | Inactive 🗸 | |
| S/B @ Dan Ryan | Active | Debris: | |
| South Bank | Inactive | | |

| TIME | LOCATION | DESCRIPTION (Type of Debris) | EST. AMOUNT | Photo | Contact |
|------|-----------------|------------------------------|----------------------------|-------|-----------|
| | | Sanitary, Wind Blown, Dumped | OF DEBRIS | # | · · · · · |
| 0830 | CSSC AT LARAM | LE ALL TYPES - | | | |
| | -+0 | Lumbor, LOGS GAMBAGE | 10miles | NO | |
| | JUNICITION CALS | 49 WIND BLOWN , Prophyla | Center or The S. CHANNA | | |
| | | From DOCK TO JUNCTION | / _ / | | |

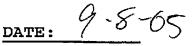
Bridge and Bank Activity

| Location | Activity Observed | | |
|----------|---------------------------------------|--|--|
| | · · · · · · · · · · · · · · · · · · · | | |
| Location | Illegal Fleeting, Barge ID #'s | | |

Signature: Jumilly !!!

| Activity | North Shore Channel | North Branch | Main and S. Branch | -CSSC-above | CSSC below Junction | Cal-Sag | Little Calumet R å ver |
|---------------------------------|---------------------------|-----------------|--------------------------|-------------|------------------------|-----------------------|-------------------------------------|
| Swimming, diving or jumping | | | | | | | |
| Jef Skiing or Tubing Wading | | | ·· | | | | |
| Canoeing, sculling, or kavaking | | | | | | 1 | |
| Fishing | ·· | · · · · | | | |) | |
| Other: <u>Per</u> . | | | | ····· | | (11/ | |
| | | | | | | | |
| Observer(s): Date: 09/07/05 | | | | | | | |





FLOATABLES

If cleanup by Debris Control is advisable contact: Channel Maintenance Office: (708) 588-4040 Greg LaFlame - (708) 220-7143 Brian Kalada - (708) 380-9804

| CSO | Lawrence Ave Inactive | Active | Racine Ave. Inactive | Active |
|----------------|--------------------------|--------------------|-------------------------|--------|
| S/B @ South | Dan Ryan Bank | Active Inactive | Debris: | |

| TIME | LOCATION | DESCRIPTION (Type of Debris) Sanitary, Wind Blown, Dumped | EST. AMOUNT OF DEBRIS | Photo # | Contact |
|------|----------|--|--------------------------|------------|---------|
| 1015 | KINZIE | GARBAGE/WIND | SMALL | | |
| 1 | | | | | |
| | | | · · · | | |
| | | | | | |

Bridge and Bank Activity

| Location | Activity Observed |
|---------------------------------------|--------------------------------|
| · · · · · · · · · · · · · · · · · · · | |
| Location | Illegal Fleeting, Barge ID #'s |

Signature:_

| Activity | North Shore Channel | North Branch | Main and S. Branch | CSSC above Junction | CSSC below Junction | Cal-Sag | Little Calumet River |
|---------------------------------|---------------------------|-----------------|--------------------------|------------------------|------------------------|---------|----------------------------|
| Swimming, diving or jumping | | | | | | | |
| Skiing or Tubing Wading | ·····, | | | | | | |
| Canoeing, sculling, or kayaking | | | | | | | |
| Other: REC BIAT | | [| 17 | | · | | |
| Comments: | | | | | | ı | |
| | | | | | | | |
| Observer(s): L. ONROY Date: | | | | | | | |
| | r | | | | | | |

TRIP LOG

PATROL: Soulport

DATE : 8 -05

FLOATABLES

If cleanup by Debris Control is advisable contact: Channel Maintenance Office: (708) 588-4040 Greg LaFlame - (708) 220-7143 Brian Kalada - (708) 380-9804

| CSO I | Lawrence Ave | Active | Racine Ave. | Active |
|---------|--------------|----------|-------------|--------|
| E | Inactive | _ | Inactive | |
| S/B @ I | Dan Ryan | Active | Debris: | |
| South I | Bank | Inactive | | |

| TIME | LOCATION | DESCRIPTION (Type of Debris) Sanitary, Wind Blown, Dumped | EST. AMOUNT OF DEBRIS | Photo # | Contact |
|------|----------|--|--------------------------|------------|---------|
| | LEMONT | FLOTSAM | ALL OVER | | |
| | | | | | |
| | | | | | |
| | | | | | |

Bridge and Bank Activity

| Location | Activity Observed |
|----------|--------------------------------|
| | |
| | |
| Location | Illegal Fleeting, Barge ID #'s |
| | |

| Recreational Survey of | Chicago Au | rea Water | Signat way Syst | em. (Ente: | approxima | te number | seen.) |
|--|---------------------------|-----------------|---------------------------|------------------------|------------------------|-----------|----------------------------|
| Activity | North Shore Channel | North Branch | Main and S. Branch | CSSC above Junction | CSSC below Junction | Cal-Sag | Little Calumet River |
| Swimming, diving or jumping Skiing or Tubing | | | | | | | |
| Wading Canoeing, sculling, or kayaking Fishing | | | | | | | |
| Other: JETSKI | | | 4 | | | | |
| Comments: | | | | | | | |
| Observer(s): | | | | | Date: 9-8-03 | | |

| PATROL: RELOCATE P | 'C | T |
|--------------------|----|---|
|--------------------|----|---|

.

DATE: 9.9. 0)

FLOATABLES

If cleanup by Debris Control is advisable contact: Channel Maintenance Office: (708) 588-4040 Greg LaFlame - (708) 220-7143 Brian Kalada - (708) 380-9804

| CSO | Lawrence Ave Inactive | e. Active | Racine Ave. A Inactive | ctive |
|----------------|--------------------------|--------------------|---------------------------|-------|
| S/B @ South | Dan Ryan | Active Inactive | Debris: | |

| TIME | LOCATION | DESCRIPTION (Type of Debris) Sanitary, Wind Blown, Dumped | EST. AMOUNT OF DEBRIS | Photo # | Contact |
|------|---------------------------------------|--|--------------------------|------------|---------|
| 1205 | Pulasili | Wood, Daper | | | |
| | | | | | |
| | | | | | |
| | · · · · · · · · · · · · · · · · · · · | | | | |

Bridge and Bank Activity

| Location | Activity Observed |
|----------|--------------------------------|
| | · |
| Location | Illegal Fleeting, Barge ID #'s |
| | |

Signature:

| Activity | North Shore Channel | North Branch | Main and S. Branch | CSSC above Junction | CSSC below Junction | Cal-Sag | Little Calumet River |
|---|---------------------------|-----------------|--------------------------|------------------------|------------------------|---------|----------------------------|
| Swimming, diving or jumping Skiing or Tubing | | | | | | | |
| Wading Canoeing, sculling, or kayaking | | | | | | | |
| Fishing Other: | | | | · | | | |
| Comments: | | | | | | | |
| Observer(s): | | ~ . 1 | A | | Date: | | |
| 1 non | 1 | SAL1 | 42A | | | | |

PATROL: JOLLATENAL Screen

DATE: 09/12/05

FLOATABLES

If cleanup by Debris Control is advisable contact: Channel Maintenance Office: (708) 588-4040 Greg LaFlame - (708) 220-7143 Brian Kalada - (708) 380-9804

| CSO | Lawrence Ave Inactive | Active | Racine Ave. Inactive · | Active |
|-------|--------------------------|----------|---------------------------|--------|
| S/B @ | Dan Ryan | Active | Debris: | |
| South | Bank | Inactive | | |

| TIME | LOCATION | DESCRIPTION (Type of Debris) Sanitary, Wind Blown, Dumped | EST. AMOUNT OF DEBRIS | Photo # | Contact |
|------|----------|--|--------------------------|------------|---------|
| 600/ | Com ED | WIND BLOW | 100 ×100 | NO | |
| | | | | | |
| | | | | | |
| | | | | | |

Bridge and Bank Activity

| Location | Activity Observed |
|----------|--------------------------------|
| | |
| | |
| Location | Illegal Fleeting, Barge ID #'s |
| | |

Signature: Rumbullun

| Activity | North Shore Channel | North Branch | Main and S. Branch | CSSC above Junction | CSSC below Junction | Cal-Sag | Little Calumet River |
|---|---------------------------|-----------------|--------------------------|------------------------|------------------------|---------|----------------------------|
| Swimming, diving or jumping Skiing or Tubing Wading | | | | 1 | | | |
| Canoeing, sculling, or kayaking Fishing | | | | | | | |
| Comments: | | | | | | | |
| Observer(s): Ki Villan | , | | | | Date: 09/13/0 | 05 | |
| <u>'''''''''''''''''''''''''''''''''''''</u> | | | | | | | |

PATROL: BOTTON STUdy

DATE: 9.1305

FLOATABLES

If cleanup by Debris Control is advisable contact: Channel Maintenance Office: (708) 588-4040 Greg LaFlame - (708) 220-7143 Brian Kalada - (708) 380-9804

| CSO | Lawrence Ave. Active | | Racine Ave. | Active |
|-------|----------------------|----------|-------------|--------|
| | Inactive | | Inactive | |
| S/B @ | Dan Ryan | Active | Debris: | |
| South | Bank | Inactive | | |

| TIME | LOCATION | DESCRIPTION (Type of Debris) Sanitary, Wind Blown, Dumped | EST. AMOUNT OF DEBRIS | Photo # | Contact |
|------|----------|--|--------------------------|------------|---------|
| 1315 | COM Ed | Lumber cops + butte | s Mel | | |
| | | / | | | |
| | | | | | · |

Bridge and Bank Activity

| Location | Activity Observed | | | | | | |
|----------|--------------------------------|--|--|--|--|--|--|
| Kudzig | 1 caner | | | | | | |
| | | | | | | | |
| Location | Illegal Fleeting, Barge ID #'s | | | | | | |
| | | | | | | | |

Signature:_

| Activity | North Shore Channel | North Branch | Main and S. Branch | CSSC above Junction | CSSC below Junction | Cal-Sag | Little Calumet River |
|---------------------------------|---------------------------------------|-----------------|--------------------------|------------------------|------------------------|---------|----------------------------|
| Swimming, diving or jumping | · · · · · · · · · · · · · · · · · · · | | | | | | |
| Skiing or Tubing Wading | | | | | | | |
| Canoeing, sculling, or kayaking | | | | | | | |
| Fishing | | | | | | | |
| Other: | | | | | | | |
| Comments: | <u></u> | | | | | | |
| Observer(s): | / | | | | Date: | | No. 61. |

PATROL: North

DATE: 9.14-05

FLOATABLES

If cleanup by Debris Control is advisable contact: Channel Maintenance Office: (708) 588-4040 Greg LaFlame - (708) 220-7143 Brian Kalada - (708) 380-9804

| CSO | Lawrence Ave Inactive | e. Active | Racine Ave. Inactive | Active |
|----------------|--------------------------|--------------------|-------------------------|--------|
| S/B @ South | Dan Ryan Bank | Active Inactive | Debris: | |

| TIME | LOCATION | DESCRIPTION (Type of Debris) Sanitary, Wind Blown, Dumped | EST. AMOUNT OF DEBRIS | Photo # | Contact |
|------|----------|--|--------------------------|------------|---------|
| | | | | | |
| | ······ | | | | |
| | | | | | |
| | | | | | |

Bridge and Bank Activity

| Location Ill | egal Fleeting, Barge ID #'s |
|--------------|-----------------------------|

Signature:_____

| Recreational | Survey | of | Chicago | Area | Waterway | System. | (Enter | approximate | number | seen.) |
|--------------|--------|----|---------|------|----------|---------|--------|-------------|--------|--------|
|--------------|--------|----|---------|------|----------|---------|--------|-------------|--------|--------|

| Activity | North Shore Channel | North Branch | Main and S. Branch | CSSC above Junction | CSSC below Junction | Cal-Sag | Little Calumet River |
|---|---------------------------|-----------------|--------------------------|------------------------|------------------------|---------|----------------------------|
| Swimming, diving or jumping Skiing or Tubing | | | | | | | |
| Wading | | | | | | | |
| Canoeing, sculling, or kayaking Fishing | | 2 | 2 | • | • | | |
| Other: | | | | | | | |
| Comments: | | | | | | | |
| Observer(s): | | | | | Date: <i>S</i> -14 | 05 | |

PATROL: South DOY NPDES

DATE: 09 15/05

FLOATABLES

If cleanup by Debris Control is advisable contact: Channel Maintenance Office: (708) 588-4040 Greg LaFlame - (708) 220-7143 Brian Kalada - (708) 380-9804

| CSO | Lawrence Ave | e. Active | Racine Ave / Active |
|-------|--------------|-----------|---------------------|
| | Inactive | | Inactive / |
| S/B @ | Dan Ryan | Active | Debris: |
| South | Bank | Inactive | · · · |

| TIME | LOC2 | ATION | | RIPTION (Ty tary, Wind Bl | | | EST. A OF DE | Photo # | Contact |
|------|------|-------|-------|------------------------------|----|--------|-----------------|------------|----------|
| | NO | FLOAT | ABLOS | NOTICED | ON | ASSIG, | unent . | | |
| | • | | | | | | | | <u>-</u> |
| | | | | | · | | | | |

Bridge and Bank Activity

| Location | Activity Observed |
|----------|--------------------------------|
| | |
| | |
| Location | Illegal Fleeting, Barge ID #'s |
| | · · |

Signature:_ Sem le1

| Activity | North Shore Channel | North Branch | Main and S. Branch | CSSC above Junction | CSSC below Junction | Cal-Sag | Little Calumet River |
|--|---------------------------|-----------------|--------------------------|------------------------|------------------------|---------|----------------------------|
| Swimming, diving or jumping | | | | | | | |
| Skiing or Tubing | | | | | | | |
| Wading | | | | | | | |
| Canoeing, sculling, or kayaking Hishing | | | | 11 | | | |
| Other: | | | | 11 | | /// | |
| Comments: | | | | | | | |
| | | | | | | | |
| Observer(s): | | | | | Date: / | | |
| K. Villari | <u></u> | | | | 09/15/ | 105 | |
| | | | | | e e e | | |

PATROL: PCI- OALTON FOR DGWINNY PILE UP FLOATABLES

DATE: 09/19/0-

If cleanup by Debris Control is advisable contact: Channel Maintenance Office: (708) 588-4040 Greg LaFlame - (708) 220-7143 Brian Kalada - (708) 380-9804

| CSO | Lawrence Ave | Active | Racine Ave. | Active |
|-------|--------------|-----------------|-------------|--------|
| | Inactive 🔨 | - | Inactive V | |
| S/B @ | Dan Ryan | Active | Debris: | |
| South | Bank | Inactive $V_{}$ | | |

| TIME | LOCATION | DESCRIPTION (Type of Debris) Sanitary, Wind Blown, Dumped | EST. AMOUNT OF DEBRIS | Photo # | Contact |
|------|--------------|--|--------------------------|------------|---------|
| 0600 | CARAM it Del | Oil | Scomma D | | |
| 0800 | KINTIE | WIND BLOUD WOOD PAPEr | SLIGHT | | |
| | | | | | |
| | | | | | |

Bridge and Bank Activity

| Location | Activity Observed |
|----------|--------------------------------|
| | |
| | |
| Location | Illegal Fleeting, Barge ID #'s |
| | |

Signature:

| Activity | North Shore Channel | North Branch | Main and S. Branch | CSSC above Junction | CSSC below Junction | Cal-Sag | Little Calumet River |
|---|---------------------------|-----------------|--------------------------|------------------------|------------------------|---------|----------------------------|
| Swimming, diving or jumping Skiing or Tubing Wading | | | | | | | |
| Canoeing, sculling, or kayaking Fishing | | | | | | | |
| Other: Comments: | | | | · | | | |
| Observer(s): K. Vellaw | | | | | Date: 09/19/ | 105 | |
| | | | | | | | |

PATROL: A.

DATE: 9.19.05

FLOATABLES

If cleanup by Debris Control is advisable contact: Channel Maintenance Office: (708) 588-4040 Greg LaFlame - (708) 220-7143 Brian Kalada - (708) 380-9804

| CSO Lawr | ence Ave. | Active | Racine Ave. | Active |
|------------|-----------|----------|-------------|--------|
| Inac | tive | | Inactive $$ | |
| S/B @ Dan | Ryan | Active | Debris: | |
| South Bank | : : | Inactive | | |

| TIME | LOCATION | DESCRIPTION (Type of Debris) Sanitary, Wind Blown, Dumped | EST. AMOUNT OF DEBRIS | Photo # | Contact |
|------|----------|--|--------------------------|------------|---------|
| | | | | | |
| | | NA | | | |
| | | | | | |
| | | · | | | |

Bridge and Bank Activity

| Location | Activity Observed |
|----------|---|
| | NA |
| Location | Illegal Fleeting, Barge ID #'s |
| | - · · · · · · · · · · · · · · · · · · · |

Signature:_

| Activity | North Shore Channel | North Branch | Main and S. Branch | CSSC above Junction | CSSC below Junction | Cal-Sag | Little Calumet River |
|---------------------------------|---------------------------|-----------------|--------------------------|------------------------|------------------------|-----------|----------------------------|
| Swimming, diving or jumping | | | | / | | | |
| Skiing or Tubing Wading | | | | NA | | · · · · · | |
| Canoeing, sculling, or kayaking | | | | | | | |
| Fishing | | | | | | | • |
| Other: | | | | | ····· | | |
| Comments: | | | | | | | |
| | | | | | | | |
| Observer(s): | | | | | Date: | | |
| Bearoch | | | | | 9-19-0 | 5 | |

PATROL: NORTH D.O.

DATE: 9-20-05

FLOATABLES

If cleanup by Debris Control is advisable contact: Channel Maintenance Office: (708) 588-4040 Greg LaFlame - (708) 220-7143 Brian Kalada - (708) 380-9804

| CSO Lawrence Ave Inactive | . Active | Racine Ave. Active |
|------------------------------|----------------------|--------------------|
| 2,1 | Active Inactive_X | Debris: |

| TIME | LOCATION | DESCRIPTION (Type of Debris) Sanitary, Wind Blown, Dumped | EST. AMOUNT OF DEBRIS | Photo # | Contact |
|------|----------|--|--------------------------|------------|---------|
| 1330 | ADDISON | VECETATION+ DEBRIS | SM | | |
| 1645 | PULASK-1 | SCATTERED WOOD | 5M. | | |
| | | | | | |
| | <u> </u> | | | | |

Bridge and Bank Activity

| Activity Observed | | | |
|-------------------|----------|--|--|
| | · · · | | |
| s | Location | | |
| 7 | Location | | |

Signature:_

| Activity | North Shore Channel | North Branch | Main and S. Branch | CSSC above Junction | CSSC below Junction | Cal-Sag | Little Calumet River |
|---|---------------------------|-----------------|--------------------------|------------------------|------------------------|---------|----------------------------|
| Swimming, diving or jumping Skiing or Tubing | | | | | | | |
| Wading | | ····· | | | | | |
| Canoeing, sculling, or kayaking Fishing | 7844 | | | | | | <u></u> _ |
| Other: | | | | | | | |
| Comments: | | | | | | | |
| Observer(s): L. CDNA8 | 14 | | | | Date: | | |

DATE: 9-20-05

PATROL: ASIAN CARP STUDY Brandon Pool Displaines River FLOATABLES

If cleanup by Debris Control is advisable contact: Channel Maintenance Office: (708) 588-4040 Greg LaFlame - (708) 220-7143 Brian Kalada - (708) 380-9804

| CSO La | wrence Ave | Active | Racine Ave. | Active |
|----------|------------|----------|-------------|--------|
| III | nactive | - | Inactive | |
| S/B @ Da | an Ryan | Active | Debris: | |
| South Ba | ank | Inactive | | |

| TIME | LOCATION | DESCRIPTION (Type of Debris) Sanitary, Wind Blown, Dumped | EST. AMOUNT OF DEBRIS | Photo # | Contact |
|------|----------|--|--------------------------|------------|---------|
| | | | · · | | |
| | | NONE | | | |
| | | 10-0-0-0 | | | |
| | | | | | |

Bridge and Bank Activity

| Location | Activity Observed |
|----------|--------------------------------|
| | |
| | |
| Location | Illegal Fleeting, Barge ID #'s |

Signature:

| Activity | North Shore Channel | North Branch | Main and S. Branch | CSSC above Junction | CSSC below Junction | Cal-Sag_ | Little Calumet River |
|---------------------------------|---------------------------|-----------------|---|------------------------|------------------------|----------|----------------------------|
| Swimming, diving or jumping | | | | | | | |
| Skiing or Tubing Wading | | | | | | | |
| Canoeing, sculling, or kayaking | | | | | | | |
| Other: | | | | | | | I |
| Comments: | | | 5 6 4 5 4 1 1 1 1 1 1 1 1 1 1 1 1 1 1 1 1 1 | | | | |
| | | | | | | | |
| Observer(s): | | min | Salo | y an | Date: | | |
| / | | | | / | | | |

DATE: 9-21-05

PATROL: ASIAN CARP STUDY Branclon Aval Des Plaines River

FLOATABLES

If cleanup by Debris Control is advisable contact: Channel Maintenance Office: (708) 588-4040 Greg LaFlame - (708) 220-7143 Brian Kalada - (708) 380-9804

| CSO | Lawrence Ave. Active | | Racine Ave. | Active | |
|-------|----------------------|----------|-------------|--------|--|
| Í | Inactive | | Inactive | | |
| S/B @ | Dan Ryan | Active | Debris: | | |
| South | Bank | Inactive | | | |

| TIME | LOCATION | DESCRIPTION (Type of Debris) Sanitary, Wind Blown, Dumped | EST. AMOUNT OF DEBRIS | Photo # | Contact |
|------|----------|--|--------------------------|------------|---------|
| | | | | | |
| | | NIDNE | | | |
| | | | | | |
| | | | | | |

Bridge and Bank Activity

| Location | Activity Observed |
|----------|--------------------------------|
| | |
| | |
| | · |
| Location | Illegal Fleeting, Barge ID #'s |

Signature:__

| Activity | North Shore Channel | North Branch | Main and S. Branch | CSSC above Junction | CSSC below Junction | Cal-Sag | Little Calumet River |
|---------------------------------|---------------------------|-----------------|--------------------------|------------------------|------------------------|---------|----------------------------|
| Swimming, diving or jumping | | | | | | | |
| Skiing or Tubing Wading | | | | | | | |
| Canoeing, sculling, or kayaking | | | | | | | |
| Fishing Other: | | | | | | | · |
| Comments: | | | × . | | | | |
| Observer(s): Date: | | | | | | | |
| | | | | | | | |

PATROL: PC1- SOUTH DO+NPDES

DATE: 09/21/05

FLOATABLES

If cleanup by Debris Control is advisable contact: Channel Maintenance Office: (708) 588-4040 Greg LaFlame - (708) 220-7143 Brian Kalada - (708) 380-9804

| CSO Lawrence Av | e. Active | Racine Ave. Active |
|-----------------|-----------|--------------------|
| Inactive | | Inactive |
| S/B @ Dan Ryan | Active | Debris: |
| South Bank | Inactive | |

| TIME | LOCATION | DESCRIPTION (Type of Debris) Sanitary, Wind Blown, Dumped | EST. AMOUNT OF DEBRIS | Photo # | Contact |
|------|-------------|--|--------------------------|------------|---------|
| 1110 | ANGO CORN . | WIND BLOWN STICKI WOD CHE | 100750 | _ | |
| | | | | | |
| | | | | | |
| | | | | | |

Bridge and Bank Activity

| Location | Activity Observed |
|----------|---------------------------------------|
| | |
| | · · · · · · · · · · · · · · · · · · · |
| Location | Illegal Fleeting, Barge ID #'s |
| | |

Signature:_ Sit. in

| Activity | North Shore Channel | North Branch | Main and S. Branch | CSSC above Junction | CSSC below Junction | Cal-Sag | Little Calumet River |
|---------------------------------|---------------------------|-----------------|--------------------------|------------------------|------------------------|---|----------------------------|
| Swimming, diving or jumping | | | | 11 | | | |
| Skiing or Tubing | | | | | | | |
| Wading | | | | | | | |
| Canoeing, sculling, or kayaking | ······ | | | -4.4.1. 20 | | ,,,,,,,,,,,,,,,,,,,,,,,,,,,,,,,,,,,,,,, | |
| Other: | | | | <u>+++++</u> 1111 | | 1111. 1741-1441 | // |
| Comments: | | | | //11/ | | | // |
| | | | | | | - | |
| Observer(s): | | | | | Date: | 1 | |
| K. VILLAM | | | | | 09/21 | 1/05 | |
| • · | | | | | | | |

DATE: 9-22-05

PATROL: ASIAN CARP STUDY Brandon Pool Dis Mounes Ever 4 CSSC @ Jash Part FLOAT

FLOATABLES

If cleanup by Debris Control is advisable contact: Channel Maintenance Office: (708) 588-4040 Greg LaFlame - (708) 220-7143 Brian Kalada - (708) 380-9804

| CSO | Lawrence Ave | Active | Racine Ave. | Active |
|-------|--------------|----------|-------------|--------|
| | Inactive | - | Inactive | |
| S/B @ | Dan Ryan | Active | Debris: | |
| South | Bank | Inactive | | |

| TIME | LOCATION | DESCRIPTION (Type of Debris) Sanitary, Wind Blown, Dumped | EST. AMOUNT OF DEBRIS | Photo # | Contact |
|------|----------|--|--------------------------|------------|---------|
| | | WOOD / DUCK WEED | | | |
| | | | | | |
| | | | | | |

Bridge and Bank Activity

| Location | Activity Observed |
|----------|--------------------------------|
| | |
| · · | |
| Location | Illegal Fleeting, Barge ID #'s |
| | |

Signature:__

| North Shore Channel | North Branch | Main and S. Branch | CSSC above Junction | CSSC below Junction | Cal-Sag | Little Calumet River |
|---------------------------|------------------|-------------------------------|------------------------|--|--|---|
| | | | | | | |
| | | | | | | |
| | | | | | | |
| | | | | | | |
| | | | | | | |
| | | | | | | |
| | | | | | | |
| | | | | | | |
| Observer(s): Date: | | | | | | |
| AVIEZ . | SALAZI | ur | | | | |
| | Shore Channel | Shore North Channel Branch | Shore North and S. | Shore Channel North Branch and S. CSSC above Junction Image: Shore Channel Image: Shore Branch Image: Shore Junction Image: Shore Channel Image: Shore Junction Image: Shore Junction Image: Shore Channel Image: Shore Junction Image: Shore Junction Image: Shore Image: Shore Junction Image: Shore Junction Image: Shore Junction Image: Shore Junction Image: Shore Image: Shore Junction Image: Shore Junction Image: Shore Junction Image: Shore Junction Image: Shore Junction Image: Shore Image: Shore Junction Image: Shore Junction | Shore Channel North Branch and S. Branch CSSC above Junction CSSC below Junction Image: | Shore Channel North Branch and S. Branch CSSC above Junction CSSC below Junction Cal-Sag Image: |

PATROL: ASIAP CARP

DATE: 4-23

FLOATABLES

If cleanup by Debris Control is advisable contact: Channel Maintenance Office: (708) 588-4040 Greg LaFlame - (708) 220-7143 Brian Kalada - (708) 380-9804

| CSO | Lawrence Ave | Active | Racine Ave. Act: | ive |
|-------|--------------|----------|------------------|-----|
| | Inactive | - | Inactive | |
| S/B@ | Dan Ryan | Active | Debris: | |
| South | Bank | Inactive | | |

| TIME | LOCATION | DESCRIPTION (Type of Debris) Sanitary, Wind Blown, Dumped | EST. AMOUNT OF DEBRIS | Photo # | Contact |
|------|----------|--|--------------------------|------------|---------|
| 1215 | JUNCTION | LEAVENWOOD | SM | | |
| | | | | | |
| | | | | | |
| | | | | | |

Bridge and Bank Activity

| Location | Activity Observed |
|----------|--------------------------------|
| | |
| | |
| Location | Illegal Fleeting, Barge ID #'s |
| | · |

Signature:___

| Activity | North Shore Channel | North Branch | Main and S. Branch | CSSC above Junction | CSSC below Junction | Cal-Sag | Little Calumet River |
|---|---------------------------|-----------------|--------------------------|------------------------|------------------------|---------|----------------------------|
| Swimming, diving or jumping Skiing or Tubing | | | | | · | | |
| Wading | | | | | | | |
| Canoeing, sculling, or kayaking | | | | | | | |
| Other: RECENT | | | | | NNL | | |
| Comments: | | | | | ······ | | |
| | | | | | | | |
| Observer(s): LONROV | 1 | | | | Date: | | |

PATROL: NORTH

DATE: 9-27-05

FLOATABLES

If cleanup by Debris Control is advisable contact: Channel Maintenance Office: (708) 588-4040 Greg LaFlame - (708) 220-7143 Brian Kalada - (708) 380-9804

| CSO | Lawrence Ave Inactive | Active | Racine Ave. Active Inactive | |
|----------------|--------------------------|--------|--------------------------------|--|
| S/B @ South | Dan Ryan Bank | Active | Debris: | |

| TIME | LOCATION | DESCRIPTION (Type of Debris) Sanitary, Wind Blown, Dumped | EST. AMOUNT OF DEBRIS | Photo # | Contact |
|------|----------|--|--------------------------|------------|---------|
| | | | | | |
| | | N/A | | | |
| | | | | | |
| | | | | | |

Bridge and Bank Activity

| | NA |
|----------|--------------------------------|
| Location | Illegal Fleeting, Barge ID #'s |

Signature:__

Recreational Survey of Chicago Area Waterway System. (Enter approximate number seen.)

| Activity | North Shore Channel | North Branch | Main and S. Bra <u>nch</u> | CSSC above Junction | CSSC below Junction | Cal-Sag | Little Calumet River |
|---|---------------------------|-----------------|----------------------------------|------------------------|------------------------|---------|----------------------------|
| Swimming, diving or jumping Skiing or Tubing | | | | | | | |
| Wading . | | | | | | | · |
| Canoeing, sculling, or kayaking Fishing | : | 2 | | | | • | |
| Other: | | · · · | | | | | |
| Comments: | | | | | | | |
| NONE | | | | | | | |
| Observer(s): | | | | | Date: 9-2- | 7-03 | |
| L h Jerogoon | | | | | | (| |

.

ALTSOUTH D.D. TRIP LOG DATE: 9-28-05

FLOATABLES

If cleanup by Debris Control is advisable contact: Channel Maintenance Office: (708) 588-4040 Greg LaFlame - (708) 220-7143 Brian Kalada - (708) 380-9804

PATROL:

| CSO | Lawrence Ave | Active | Racine Ave., Active |
|-------|--------------|----------|---------------------|
| | Inactive | | Inactive_/ |
| S/B @ | Dan Ryan | Active | Debris: |
| South | Bank | Inactive | |

| TIME | LOCATION | DESCRIPTION (Type of Debris) Sanitary, Wind Blown, Dumped | EST. AMOUNT OF DEBRIS | Photo # | Contact |
|------|----------|--|--------------------------|------------|---------|
| | | POPE | | | |
| | • | · · · | | | |
| | | | | · . | |
| F | • | | | | |

Bridge and Bank Activity

| Location | Activity Observed | | | | | |
|----------|--------------------------------|--|--|--|--|--|
| | | | | | | |
| | | | | | | |
| Location | Illegal Fleeting, Barge ID #'s | | | | | |
| | | | | | | |

| Recreational Survey of Chicago Area Waterway System. (Enter approximate number seen.) | | | | | | | | | |
|---|---------------------------|-----------------|--------------------------|------------------------|------------------------|---------|----------------------------|--|--|
| Activity | North Shore Channel | North Branch | Main and S. Branch | CSSC above Junction | CSSC below Junction | Cal-Sag | Little Calumet River | | |
| Swimming, diving or jumping Skiing or Tubing Wading | | | | | | | | | |
| Canoeing, sculling, or kayaking Fishing | | | | | | 11: | | | |
| Other: Comments: | | | l | | | · | | | |
| | | • | • | • | | • | | | |
| Observer(s): | Ц | | | | Date: | | | | |